

# MINUTES COMMUNITY SERVICES AND PLANNING COMMITTEE

## **GWYDIR SHIRE COUNCIL**

## **THURSDAY 11 MARCH 2021**

## **COMMENCING AT 9.15 AM**

## **ROXY MEETING ROOM BINGARA**

Present:

Councillors: Cr. John Coulton (Mayor), Cr. Catherine

Egan (Deputy Mayor), Cr Marilyn Dixon OAM, Cr. Jim Moore, Cr. Geoff Smith, Cr. David Coulton, Cr Stuart Dick, Cr Tiffany Galvin and Leeah Daley (Deputy General

Manager)

Staff: Max Eastcott (General Manager), Helen Thomas

(Manager, Finance), Alex Eddy (Manager, Engineering Services), Patsy Cox (Planning Officer for Item 2) and

Thaiis Simpson (Administrative Assistant)

Public: Mr Craig Warby

Visitor: Nil

This is page number 1 of the minutes of the Community Services and Planning Committee held on Thursday 11 March 2021

Chairman ......

## **DISCLAIMER**

No responsibility whatsoever is implied or accepted by the Gwydir Shire Council for any act, omission or statement or intimation occurring during and Council or Committee meetings.

The Council disclaims any liability for any loss whatsoever and howsoever caused arising out of reliance by any person or legal entity on any such act, omission or statement or intimation occurring during Council or Committee meetings.

Any person or legal entity who acts or fails to act in reliance upon any statement, act or omission made in a Council or Committee meeting does so at that person's or legal entity's own risk.

In particular and without derogating in any way from the broad disclaimer above, in any discussion regarding any planning application or application for a licence, any statement or intimation of approval made by any member or officer of the Council during the course of any meeting is not intended to be and is not taken as notice of approval from the Council.

Gwydir Shire Council wishes to advise that any plans or documents contained within this agenda may be subject to copyright law provisions and that the express permission of the copyright owner(s) should be sought prior to their reproduction.

Members of the public should note that no action should be taken on any item discussed at a Council or Committee meeting prior to written advice on the resolution of council being received.

Agendas and minutes are available on the Council's website http://www.gwydirshire.com/

This is page number 2 of the minutes of the Community Services and Planning Committee held on Thursday 11 March 2021

## OFFICIAL OPENING AND WELCOME - MAYOR

**APOLOGIES** Cr Frances Young

## **COMMITTEE RESOLUTION**

THAT the apology of Cr Frances Young is accepted.

(Moved Cr Egan, seconded Cr Smith)

#### **CONFIRMATION OF THE MINUTES**

### **COMMITTEE RESOLUTION**

THAT the Minutes of the previous Community Services and Planning Committee Meeting held on Thursday 12 November 2020 as circulated be taken as read and CONFIRMED.

(Moved Cr D Coulton, seconded Cr Dick)

#### PRESENTATION NII

CALL FOR THE DECLARATIONS OF INTERESTS AND CONFLICTS OF INTEREST NII

#### **COMMITTEE OF THE WHOLE - CONFIDENTIAL ITEMS**

## **COMMITTEE RESOLUTION**

THAT the Council resolve into Confidential Session, Committee of the Whole and that in the public interest and in accordance with Section 10A(2)(a) of the Local Government Act, 1993, the public and press be excluded from the meeting to consider Item(s) listed on the agenda.

(Moved Cr Egan, seconded Cr Galvin)

This is page number 3 of the minutes of the Community Services and Planning Committee held on Thursday 11 March 2021

## ADOPTION OF THE RECOMMENDATIONS OF THE CONFIDENTIAL SESSION

## **COMMITTEE RECOMMENDATION TO COUNCIL:**

THAT the recommendations of the Confidential Session, namely:

**Request from the Warialda Chamber of Commerce** 

THAT the Council not proceed with any further land purchases, not included in its adopted budget, at this time.

FURTHER that the Council will consider any application to use Council controlled land for regular or special event markets upon application.

are recommended to Council for adoption.

(Moved Cr Egan, seconded Cr Galvin)

This is page number 4 of the minutes of the Community Services and Planning Committee held on Thursday 11 March 2021

Chairman .....

Item 1 Monthly Town Utilities Report for February 2021

FILE REFERENCE 21/5016

**DELIVERY PROGRAM** 

GOAL: 5. Organisational Management

OUTCOME: 5.1 CORPORATE MANAGEMENT

STRATEGY: 5.1.3 Administrative functions - GM - internal

**AUTHOR** General Manager

## STAFF DISCLOSURE OF INTEREST NIL

## **TOWN UTILITIES**

This report details the work carried out by Town Utilities during February.

## Water and Sewer

During February, Water and Sewerage operators attended 25 service line repairs and three water main breaks and repaired six sewer blockages. Other work was undertaken at the Warialda Truckwash facility, The Living Classroom, Myall Creek, The Roxy, Bingara swimming pool, Bingara Caravan Park and Whitfeld Place, Bingara.

Ten members of the Bingara U3A group enjoyed a tour of the Bingara Water Treatment Plant on Monday 11 February. The group showed a lot of interest and were appreciative of the tour.



Bingara U3A group at Water Treatment Plant

This is page number 5 of the minutes of the Community Services and Planning Committee held on Thursday 11 March 2021

Chairman ......

## Truck wash data for February

There were 45 trucks use the facility in February, average wash down time was 55 minutes and total water used was 195KL. The estimated income for February is \$2,444 less monitoring fees.

## **Grant Projects**

## Federal Drought Program

All Abilities Park – shade sails, turf and irrigation will be included as part of the Federal Drought funding. Prices for landscaping and turf have been requested and work will be undertaken during March. Shade Sails have been measured and guotations requested.

New fencing was erected at Bingara pool and Cunningham Park during February.



New fence at Bingara Pool

A new 350KL Rhino water tank was installed at Upper Horton during February as part of the project to improve water supply to the sports ground; it will also be used for storage of water for fire-fighting.



New tank installed at Upper Horton

## State Drought Program

Cunningham Park shelters and BBQ have been ordered and will be installed by end of June 2021. The structures are similar to the Gwydir river foreshore shelters.

This is page number 6 of the minutes of the Community Services and Planning Committee held on Thursday 11 March 2021

Plans have been developed for Cunningham Park toilet block. The new toilet block will be installed facing Copeton Dam Road and will include an accessible toilet. Work is expected to start on the building in April 2021. When complete the old existing toilet block will be demolished and a picnic shelter installed in the same location.

## COVID 19 - Stimulus Program

Funding has been received under the Covid 19 Stimulus Package to erect shelters and picnic tables in both Captain Cook Park and Nicholson Oval, Warialda.

Batterham's lookout in Bingara will also have major works undertaken including guard rails and barrier fencing under this funding program.

## Crown Land Phase 2 Stimulus funding

Request for quotations for the refurbishment of the Grandstand at the Bingara Showground was advertised in February. Three local builders have shown interest in the project.

## Parks and Gardens

As part of the town improvements in Bingara, a number of Chinese Pistachio trees were planted in West Street, Bingara during February. Work has commenced in Riddell Street outside the school to plant additional trees.



Trees in West Street

This is page number 7 of the minutes of the Community Services and Planning Committee held on Thursday 11 March 2021

All parks and gardens continue to be maintained. Council undertakes weekly inspections of playgrounds and cleaning of handrails and touch areas. Mowing, weed control, irrigation, hedging, and trimming were routinely undertaken during February.

Myall Creek and the Glacial area are inspected on a weekly basis.

## Workshops and Depots

Following a request to Council by the Warialda Rotary Club in November, a lockable gate has been fitted in the fence on the walkway over Reedy Creek to allow the Rotary Club access to mow the creek bank.



New gate in fence over Reedy Creek

As part of the Gwydir River Foreshore Management Plan, Council agreed to install 'honesty boxes' in six of the free camping areas along the Gwydir River allowing campers to contribute. The locked boxes will be concreted into the ground to a depth of 1 metre.



Anthony Logan with one of the honesty boxes

## Staff

One new Heavy Commercial Vehicle apprentice and two school based trainee mechanics commenced in February.

This is page number 8 of the minutes of the Community Services and Planning Committee held on Thursday 11 March 2021

## Community Services and Planning Committee - 11 March 2021 Gwydir Shire Council

## Workshops

Total number of services for the month - Bingara and Warialda	27
Total number of individual jobs for the month - Bingara and Warialda	103

## Repairs completed in Warialda workshop.

**P1684 Compactor** remove and replace exhaust manifold (cracked); replace all brake lines and brake shoes and have boosters repaired; clean out radiator; check operation of air conditioning; change all diffs and planetary

P1933 lime spreader truck - fit new batteries

**P1713 Jet master** - repairs to PTO; fit rear broom; repairs to bent rear hopper

P1905 Toro mower - replace worn out deck

**P1662 Isuzu water cart** - replace air valves x 3 and brake booster; repairs to air conditioner

P1715 light truck - replace batteries x 2

P1317 slasher - replace clutches x 4

P1963 Versatile tractor - fit new batteries

**P1474 Ammann pad foot roller** - fitting of hard facing plates to pads (welding)

P1931 Kia Carnival - sent to Tamworth to have gearbox recalibrated

P1891 Reclaimer - repairs to water delivery hose

P1857 Naroo car - service and install 2 new tyres.

P1950 Kubota skid steer - install 2 new brooms.

P1851 Toyota Kluger - replace right hand front wheel bearing

P1686 Isuzu light truck - replace front shackle pins and bushes

## Repairs completed in Bingara workshop

P1437 light truck - repair coolant leak

P1428 Western Star - repairs to air conditioner

P1717 Toyota utility - replace engine

P1655 utility - repairs to fuel tank wiring

P1629 light truck - fit 2 new tyres

**P1677 utility** - fit 2 new safety lights and 2 new front tyres

P1464 Jet patcher truck - fit 3 new tyres

P1721 grader - fit new cutting edge

P1133 mini roller - fit new scraper arms

P1464 excavator fit new track roller fit new pin to hitch

P1786 water cart - rebuild PTO pump


P1827 Toro mower - repairs to PTO

P1866 tractor - fit new rear tyre

P1725 tractor - repairs to front hub

P1466 Jet patcher - electrical repairs to auxiliary motor

This is page number 9 of the minutes of the Community Services and Planning Committee held on Thursday 11 March 2021



P1684 – Compactor – in for major repairs

## OFFICER RECOMMENDATION

THAT the report be received

## **ATTACHMENTS**

There are no attachments for this report.

## **COMMITTEE RECOMMENDATION TO COUNCIL:**

THAT the Monthly Town Utilities Report for February 2021 report be received.

(Moved Cr Galvin, seconded Cr D Coulton)

This is page number 10 of the minutes of the Community Services and Planning Committee held on Thursday 11 March 2021

# Community Services and Planning Committee - 11 March 2021 Gwydir Shire Council

Item 2 Change of Use of an Existing Building from a Dwelling to a

Neighbourhood Shop/Café/Take Away Food and Drink

**Premises** 

FILE REFERENCE 21/5019

**DELIVERY PROGRAM** 

GOAL: 1. A healthy and cohesive community

OUTCOME: 2.1 OUR ECONOMY IS GROWING AND SUPPORTED

STRATEGY: 2.1.2 Support the growth of our business community -

**OCD** - external

**AUTHOR** Planning Officer

STAFF DISCLOSURE OF INTEREST NII

TABLED ITEMS Nil

## **BACKGROUND**

Council received an application for the conversion of an existing dwelling to a neighbourhood shop/café/take away food and drink premises. Based on assessment of the proposal under S4.15 of the *Environmental Planning and Assessment Act, 1979,* it is considered that the merits of the proposal warrant development approval subject to the recommended conditions of consent.

The application was lodged by Craig and Kate Warby (property owners) and was received by Council on 8 January 2021 but not officially lodged until the 14 January 2021 (once the development application fees were paid).

## **COMMENT**

Development Application (DA 3/2021) was lodged on the 14 January 2021, for the conversion of the existing dwelling at 49 Railway Parade, Gravesend, to a neighbourhood shop/café/take away food and drink premises. The conversion of the property to its proposed new use will include internal and external building alterations (Kitchen, shop floor area, storage area, staff water closet, closure of window, relocation of front door and windows and addition of a side door to access outdoor dining deck), the addition of a 31.82 square metre outdoor dining area/deck (enclosed with a balustrade and accessibility ramp with direct access from the footpath), the replacement of the existing fence along the eastern boundary, the construction of a new fence along part of the northern boundary (boundary along Railway Parade), the installation of a rear lane access and the installation of an enclosed ice unit with access from the footpath along Railway Parade.

The proposed development purpose is to satisfy a community need that is no longer available to the residents of Gravesend and the surrounding areas.

This is page number 11 of the minutes of the Community Services and Planning Committee held on Thursday 11 March 2021

<b>_</b>					
Chairman					

The internal demolition of the building was undertaken prior to the lodgment of this development application.

## **Site location**

The proposed development is to be situated on the allotment known as Lot 94, DP 664155, 49 Railway Parade, Gravesend and is owned by Craig and Kate Warby (the applicant). The property is located within the village of Gravesend with road frontage to Railway Parade, which forms part of the Gwydir Highway, a major highway running east-west (generally) through the northern section of NSW. The village of Gravesend is located west of Warialda (26km), 46 kilometres North West of Bingara and 54 kilometres East of Moree (see Figure 1 – Location Map below). The property does not have access to the urban laneway, known as Old Church Lane, along the southern boundary but have requested an access be provide as a part of this development. According to land title records the total area of Lot 94, DP 664155 is 1012 square metres (See Figure 2 – Property Map).

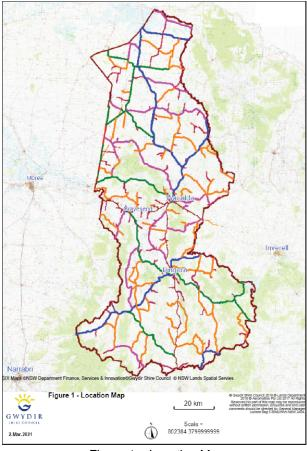


Figure 1 – Location Map

This is page number 12 of the minutes of the Community Services and Planning Committee held on Thursday 11 March 2021

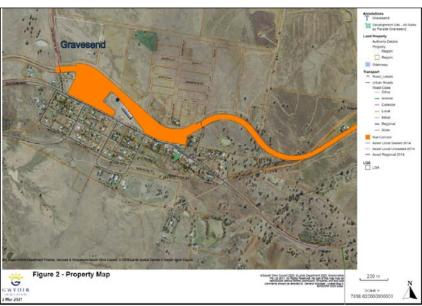


Figure 2 - Property Map

## Site Description and Uses

The existing building located on 49 Railway Parade was erected in or shortly after 1957 as a bank by National Australia Bank (BA 11/57). The building was then converted to a dwelling in 1980 (BA 47/80). The current proposed change of use will convert the building from a dwelling to a neighbourhood shop/café/take away food and drink premises and will include areas to eat in.

The subject land slopes away from the road frontage with Railway Parade at approximately 1-5%. The site soils are classified as chromosols consisting of red-brown earths (sandy loam to light clay loam overlying a clay subsoil with a coarser texture). The land is classified as a category 4 according to the Land and Soil Capability Mapping for NSW. Category 4 land have moderate to severe limitations for cultivation and livestock grazing. The soils are not identified as having salinity or acid sulphate issues.

## Surrounding land uses

The property 49 Railway Parade is bounded by a dwelling to the west (47 Railway Parade), an unoccupied shop with detached occupied dwelling to the east (51 Railway Parade), the Gravesend Hotel across Railway Parade to the north (16 Railway Parade) and an occupied residential property across Old Church Lane to the south (10-14 Old Church Lane). The predominant use/s of the surrounding properties is residential and commercial.

This is page number 13 of the minutes of the Community Services and Planning Committee held on Thursday 11 March 2021

# Community Services and Planning Committee - 11 March 2021 Gwydir Shire Council

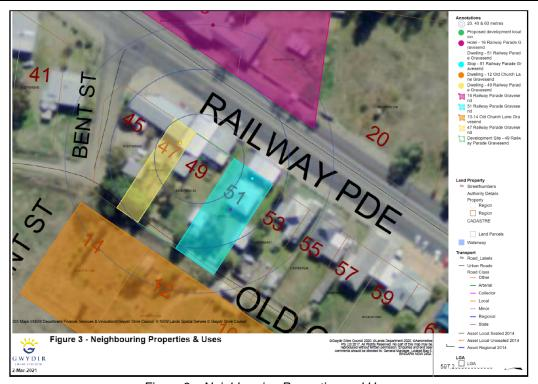


Figure 3 — Neighbouring Properties and Uses

Amoutation

Proposed botton of or writ

Proposed botton of or write

Proposed botton of or writ

Proposed botton of or write

Proposed botton

Figure 4 – Site Analysis

Figure 3 above depicts the location of the proposed development site in relation to neighbouring properties and their uses. Figure 4 above provides

This is page number 14 of the minutes of the Community Services and Planning Committee held on Thursday 11 March 2021

further detail of distances between the proposed development and the neighbouring buildings which is also provided in Table 1 below.

Locations	Direction	Approx. Distance (m) from proposed development and neighbouring building
Dwelling 47 Railway Parade	West northwest	3
Dwelling 12 Church Lane	South west	55
Dwelling 51 Railway Parade	South southeast	10
Shop 51 Railway Parade	East	7
Hotel 16 Railway Parade	North	30

Table 1 Location of adjoining and nearby properties

The closest dwelling to the proposed development is 47 Railway Parade, Gravesend. An external fire rated wall (FRL 90/90/90) will be installed along the entire western wall of 49 Railway Parade in accordance the National Construction Code – Building Code of Australia for Class 6 building. Additionally, there will be no windows along this wall to prevent privacy impacts and the transference of noise and/or fire. The other building of concern is the detached dwelling located behind the shop at 51 Railway Parade, which will be located approximately 10 metres from the proposed outdoor dining area. At present, this dwelling shall likely be impacted by noise and overlooking from the deck area (nominated as BYO outdoor dining).

## **CONSULTATION**

#### Public consultation, referrals and submissions

The application was notified, in accordance with Section 3 of the Gwydir Shire Council Community Participation Plan 2019 as detailed in the following table.

The public consultation included:

 Notification of nearby and potentially affected landholders and residents during the exhibition period.

Notification Type:	Notification via letters of owners of all adjoining and surrounding properties and
Type A	<ul> <li>any other individual, organisations and/or public authorities likely to have an interest in the proposed development; and</li> <li>Exhibition on proposed development on Council's websites and may also be exhibited at Council's Officers.</li> </ul>
Notifications:	
Landowners/Occupiers	Adjacent/adjoining landowners were notified in writing - submission period of 14 days.
Exhibition period	Website - 14 days
Advertising in Local Newspaper	-
Referrals/Concurrences & Con	nments:
External consultations	-

This is page number 15 of the minutes of the Community Services and Planning Committee held on Thursday 11 March 2021

Chairman .....

## Community Services and Planning Committee - 11 March 2021 Gwydir Shire Council

Internal consultations	-
Other	Nil
Submissions received:	
Public Submissions received	2 public submission was received
Other Submissions received	-

Table 2 – Gwydir Shire Council Participation Plan 2019

## THE DEVELOPMENT PROPOSAL

The main component of the applicant's proposal includes the following:

- ⇒ Change the existing use of the building from a dwelling to a mixed use which includes the operation of neighbourhood shop, café and take away food and drink premises.
- ⇒ The conversion shall include:
  - ⇒ internal and external building alterations (Kitchen, shop floor area, storage area, staff water closet, closure of window, relocation of front door and windows and addition of a side door to access outdoor dining deck),
  - the addition of a 31.82 square metre outdoor dining area/deck (enclosed with a balustrade and accessibility ramp with direct access from the footpath),
  - the replacement of the existing fence along the eastern boundary,
  - the construction of a new fence along part of the northern boundary (boundary along Railway Parade),
  - ⇒ the installation of a rear lane access, and
  - the installation of an enclosed (1800mm fenced) ice unit/dispenser/refrigeration unit with separate access from the footpath along Railway Parade.

Figure 5 below provides the proposed layout development.

This is page number 16 of the minutes of the Community	√ Services and Planning
Committee held on Thursday 11 March 2021	

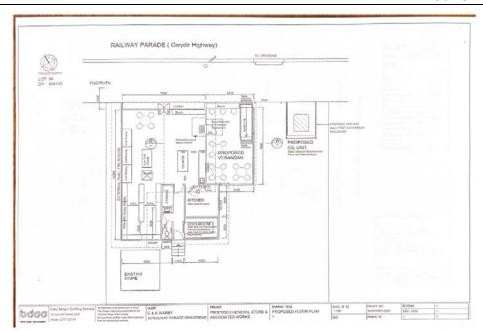


Figure 5 – Proposed Floor Plan

The proposed development also intends to obtain a packaged liquor license and provided a BYO outdoor dining area, Figure 6 below shows the areas intended for these uses.

This is page number 17 of the minutes of the Community Services and Planning Committee held on Thursday 11 March 2021

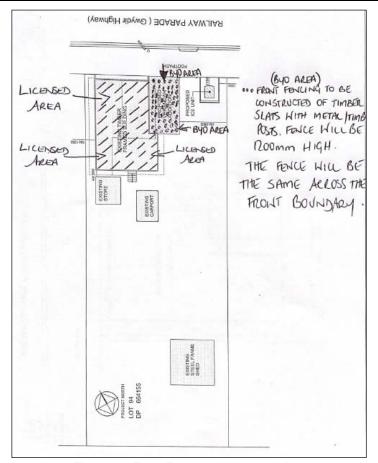


Figure 6 - Front Fence and Licensed Area

The primary purpose of the proposed development is to provide the Gravesend community with a place to obtain day to day grocery and fresh food items (e.g. fresh bread, fruit and vegetables, diary, eggs, newspapers, other standard food and household items). Equally, the purpose of the development is to provide a place to dine in, socialise or obtain take away light meals, hot and cold food and drinks.

The proposed operating hours for the development were stated in the Statement of Environmental Effects as Monday to Sunday, 5am to 10pm. These hours were further clarified by the proponent in their response to the submissions received by Council during the notification and exhibition period. Thus, the proponent states:

- That the BYO facility would not be operational until 10am daily, even though permission is sought to have trading hours from 5am – 10pm.
- The regular trading hours have not been confirmed as yet but are generally expected to be 7am to 6pm Monday to Friday with shortened hours on the weekend.
- There will be occasions that hours will be extended past these times due to seasonal demands and private social gatherings, e.g. harvest, planting, daylight savings and birthday parties.

This	is page	number	18 of the	minutes	of the	Community	Services	and	Planning
Con	nmittee h	neld on T	hursday 1	11 March	2021				

## Community Services and Planning Committee - 11 March 2021 Gwydir Shire Council

- The operating hours will fall between the different regulated noise control times.
- The package liquor license shall set hours of availability for the sale of take-away alcohol

The site of the development has existing access to mains electricity and water, an onsite sewerage management system and access off Railway Parade.

The proponent has requested that a piped culvert be provided by Council to enable access to the property (49 Railway Parade, Gravesend) from the rear lane (Old Church Lane). It is intended that during the construction and operation of the proposed development, all employee and service personnel will access (and park in the rear of the property) the site via Old Church Lane. All delivery vehicles (e.g. groceries, frozen goods, packaged liquor and other items) shall park along Railway Parade. Deliveries shall occur three or four times a week, shall not obstruct the traffic flow and will be short in duration.

Due to the distance between the proposed BYO Outdoor Dining deck/area and the detached dwelling at 51 Railway Parade, Gravesend, being approximately 10 metres, some privacy and noise impact concerns have been raised. At present, the boundary fence between the two properties consist of a low ring-lock fence with a vine growing over it (see Figure 7 below). The proponent intended to replace this fence with a 1800mm high solid fence, this fence is considered exempt from obtaining development consent under State Environmental Planning Policy (Exempt and Complying Development Codes) 2008.

However, during the site inspect it became apparent that a fence with a height of 1800mm would not be enough to adequately mitigate any noise or privacy impacts. It has been recommended to the proponent that a 2100mm high solid fence should be erected for at least some of the boundary line (between the front boundary and the rear of the neighbouring detached dwelling at 51 Railway Parade). A fence with a height of more than 1800mm will need consent from Council. The proponent wishes the 2100mm high fence to be determined as part of the proposed development. See Attachment 4.

This is page number 19 of the minutes of the Community Services and Planning Committee held on Thursday 11 March 2021



Figure 7 – View of Dwelling at 51 Railway Parade while standing at proposed kitchen window at 49 Railway Parade.

Note: the piece of Colorbond leaning on the fence is approximately 1800mm high

### STATUTORY PLANNING CONSIDERATIONS

## **Gwydir Local Environment Plan 2013 (GLEP)**

The proposed development site is in the RU5 Village zone under the GLEP. The proposed development is for the conversion of a Class 1a building to a Class 6 building and the operation of a Neighbourhood shop/café/take away food and drink premises. As such is permissible development in the RU5 Village zone with Council consent.

The proposed development is also compliant with all other relevant sections of the GLEP. For more detailed information regarding the above see Attachment 1 of this report.

## Section 94 Development Contribution Plan No. 1 – Traffic Generating Development (DCP)

The proposed development is not development to which the DCP applies.

For more detailed information regarding the above see Attachments 1 and 2 of this report.

## **Gwydir Local Strategic Planning Statement**

The proposed development is considered consistent with the values and objectives of the Gwydir Local Strategic Planning Statement.

## **New England North West Plan 2036**

The proposed development is considered consistent with the objectives of the New England North West Regional Plan and the key priorities of the Gwydir Shire.

This is page number 20 of the minutes of the Community Services and Planning Committee held on Thursday 11 March 2021

## **State Legislation**

# **Environmental Planning and Assessment Act 1979 and Environmental Planning and Assessment Regulations 2000**

The proposed development is not classified as *designated development* under the provisions of Schedule 3 of the *Environmental Planning and Assessment Regulation*, 2000. See Attachment 3 of this report.

Further, the proposal does not require approvals listed under Section 91 of the *Environmental Planning and Assessment Act, 1979* and is therefore not classified as an integrated development.

Consequently, it is determined that the proposed development is local development.

## Other State Legislation relevant to the proposed development

The proposed development is considered compliant with the following Acts.

For further detail see Attachment 1 of this report.

- Liquor Act 2007
- Food Act 2003 and Food Regulation 2015
- Protection of the Environment Operations Act 1997

## State Environmental Plan Polices and Development Codes (SEPP's)

The proposed development is considered to be compliant with the following relevant SEPP's. For further detail see Attachment 1 of this report.

- State Environmental Planning Policy 55 Remediation of Land
- State Environmental Planning Policy (Koala Habitat Protection) 2019

#### **Federal Legislation**

The proposed development is considered compliant with the following relevant Federal Legislation. For further detail see Attachment 1 of this report.

Environment Protection and Biodiversity Conservation Act 1999

## **Site Suitability and Potential Impacts**

The perceived impacts of the conversion of the existing building into a neighbourhood store/café/take away food and drink premises are limited to the neighbouring dwellings. These impacts, mainly noise and privacy impacts, can be adequately mitigated by the erection of a 2100mm high fence along the eastern boundary and the approval of appropriate operating hours to preserve the neighbourhood's right to peace and quiet in the most sensitive hours of the day (e.g. prior to 7am and after 9pm).

The proposed development site has existing access to the main road, being Railway Parade/Gwydir Highway) and adequate street parking, thus it is not expected that traffic using the proposed development shall overpower the existing road infrastructure.

The construction of a secondary access from Old Church Lane shall provide the business owners and employees rear access to the property and to the

This is page number 21 of the minutes of the Community Services and Pla	anning
Committee held on Thursday 11 March 2021	

Chairman .....

## Community Services and Planning Committee - 11 March 2021 Gwydir Shire Council

proposed onsite parking area (owners' and employees' parking only). The Council has agreed to provide this access off the rear lane.

No other significant impacts are expected, and the expected impacts are considered adequately mitigated, as such the site is therefore considered suitable for the development.

Full details for this section are discussed in Attachment 1 of this report.

#### CONSULTATION

The proposed development was notified under Gwydir Shire Council's Community Participation Plan for a period of 14 days. Council received two submissions regarding the proposed development.

The concerns raised in the submission were referred to the applicant for comment. A summary of the public submissions along with the applicant's response is provided below.

 Privacy/overlooking impacts on the neighbouring dwellings are a major concern, given the proposed opening hours and type of operation (BYO Alcohol and outdoor dining);

Construction of an 1800mm high corrugated iron fence on the eastern boundary will take place. This was not included in the initial DA as a DA is not required for this. Removal of existing fence can be done in consultation with neighbouring landowner.

Further to above recommendation, we could instead construct a 2100mm high corrugated fence to further negate any privacy & noise concerns, if Council would allow this to take place.

2. Noise impacts on the neighbouring dwellings are a major concern, given the proposed opening hours and type of operation (BYO Alcohol and outdoor dining);

The BYO facility would not be operational until 10am daily, even though permission is sought to have our Trading Hours from 5am – 10pm.

The proposed hours are allowing us to trade during seasonal periods throughout the year i.e. Harvest, Planting & Daylight Savings.

Our hours of trade will fall between the difference regulated noise control times. Our understanding is that the noise control limits do not apply to persons sitting in an outdoor dining space.

3. Availability of take-away alcohol from 5.00am in the morning to 10.00pm at night – 7 days per week;

Refer to point 2.

Take away alcohol will not be available prior to 10am daily as per licensing regulations. The sale of liquor will conclude as per the daily hours of operation, e.g. Mon – Thursday 10am -6pm or Friday 10am – 8pm.

4. Overall hours of operation being 5.00am to 10.00pm, 7 days per week;

This is page number 22 of the minutes of the	e Community	Services and	Planning
Committee held on Thursday 11 March 202	1		

Chairman			
O	 	 	

Our regular trading hours are not confirmed as yet and will be determined by our customer base, however, it is anticipated that they may be 7am to 6pm Monday to Friday with shortened hours on the weekend.

There will be occasions that our hours will extend past these times due to seasonal demands and private social gatherings, i.e. Harvest, Planting, Daylight Savings or Birthday Party.

We were advised by staff at Gwydir Shire Council to submit our maximum hours to cover seasonal variations i.e. Harvest, Planting, Occasional Social Gatherings. We have followed this advice as per hours noted on our DA.

- 5. The need for a licensed take-away bottle shop in a small community that already has a Hotel which is in close proximity to the proposed development; and
  - Our application for a licensed / BYO premises came about as a result of continued community requests and comments. We have been made aware that the current licensed establishment does not have a regular and consistent supply of take away alcohol and does not cater to the needs of the majority of the Gravesend community.
- 6. No indication of any appropriate privacy screening or boundary fencing/screening in the proposed development application that would help with expected privacy and noise issues that could be experienced by the two neighbouring dwellings.

Please refer to point 1 above.

The proposed development was not referred internally (to other Council Departments) nor externally (to NSW Government Departments or Agencies)

## CONCLUSION

It is considered that the development application submitted to Council by Craig and Kate Warby, being the conversion of an existing building from a dwelling to a neighbourhood shop/café/take away food and drink premises, has satisfactorily addressed the:

- S4.15 matters for consideration of the Environmental Planning and Assessment Act, 1979, and
- potential impacts of the proposal can either be mitigated or managed,
- proposal in generally in the public interest

Based on this assessment, it is considered that the merits of the proposal warrant development approval subject to the recommended draft conditions of consent.

Conditions of consent establish compliance controls and performance and environmental audits to mitigate the environmental impacts of the proposal to an acceptable level.

This is page number 23 of the minutes of the Community Services and Planning Committee held on Thursday 11 March 2021

#### OFFICER RECOMMENDATION

THAT this report be received, noted and that the proposal for the change of use of the existing building from a dwelling (Class 1a) to neighbourhood shop/café/take away food and drink premises (Class 6), including:

- internal and external building alterations (kitchen, shop floor area, storage area, staff water closet, closure of window, relocation of front door and windows and addition of a side door to access outdoor dining deck)
- the addition of a 31.82 square metre outdoor dining area/deck (enclosed with a balustrade and accessibility ramp with direct access from the footpath)
- the installation of a rear lane access to be provided by the Council, and
- the installation of an enclosed self-serve ice unit with continual and direct access from the footpath along Railway Parade located on the property known as Lot 94 DP 664155, 49 Railway Parade, Gravesend, be approved subject to the attached draft schedule of conditions.

FURTHER that the existing fence between 49 and 51 Railway Parade be replaced with a 2100mm high solid fence. This fence is to run from the front boundary line to a point level with the rear of the detached dwelling located at 51 Railway Parade, Gravesend (approximately 25 metres). Where the fence is located on a slope the fence must not be more than 2400mm above ground level (existing) at each step. The fence shall be completed prior to the operation of the business.

### **ATTACHMENTS**

**AT-** Attachments

## **COMMITTEE RECOMMENDATION TO COUNCIL:**

THAT this report be received, noted and that the proposal for the change of use of the existing building from a dwelling (Class 1a) to neighbourhood shop/café/take away food and drink premises (Class 6), including:

- internal and external building alterations (kitchen, shop floor area, storage area, staff water closet, closure of window, relocation of front door and windows and addition of a side door to access outdoor dining deck)
- the addition of a 31.82 square metre outdoor dining area/deck (enclosed with a balustrade and accessibility ramp with direct access from the footpath)
- > the installation of a rear lane access to be provided by the

This is page number 24 of the minutes of the C	Community Services and Planning
Committee held on Thursday 11 March 2021	

n	

Council, and

the installation of an enclosed self-serve ice unit with continual and direct access from the footpath along Railway Parade located on the property known as Lot 94 DP 664155, 49 Railway Parade, Gravesend, be approved subject to the attached draft schedule of conditions.

FURTHER that the existing fence between 49 and 51 Railway Parade be replaced with a 2100mm high solid fence. This fence is to run from the front boundary line to a point level with the rear of the detached dwelling located at 51 Railway Parade, Gravesend (approximately 25 metres). Where the fence is located on a slope the fence must not be more than 2400mm above ground level (existing) at each step. The fence shall be completed prior to the operation of the business.

(Moved Cr Egan, seconded Cr Dixon OAM)

Upon being put to the meeting, the motion was declared carried.

For the Motion were Crs Dick, Dixon OAM, Egan, J Coulton, Moore, Smith, D Coulton, Galvin and Mrs Leeah Daley Total (9).

Passed unanimously

Cr Young was an apology for the meeting

This is page number 25 of the minutes of the Community Services and Planning Committee held on Thursday 11 March 2021

Change of Use of an Existing Building from a Dwelling to a Neighbourhood Shop/Café/Take Away Food and Drink Premises

#### Attachment 1

#### STATUTORY PLANNING CONSIDERATIONS

In determining the Development Application, Council is required to consider those matters listed under Section 4.15 of the *Environmental Planning and Assessment (Amendment) Act, 1979.* Matters of consideration are as follows:

#### 1 S4.15 (1) (a)(i) Provision of any Environmental Planning Instrument

#### 1.1 Gwydir Local Environmental Plan 2013

The subject development is located with the Gwydir Shire Council area and as such is governed by the Gwydir Local Environment Plan 2013 (GLEP).

The relevant aims of this GLEP plan are:

- to encourage the proper management, development and conservation of environmental, economic and social resources in Gwydir,
- (b) to facilitate economic growth and development consistent with the aim specified in paragraph (a) and that:
  - (i) minimise the cost to the community of fragmented and isolated development, and
  - facilitates the efficient and effective delivery of amenities and services, and
  - (iii) facilitates stimulation of demand for a range of residential, enterprise and employment opportunities and promotes agricultural diversity, and
  - utilises, where feasible, existing infrastructure and roads when considering new development and future potential development,
- to facilitate development in accordance with flood management planning.
- (d) to facilitate development that is compatible with adjoining and nearby uses,
- to facilitate development that is appropriate in scale and type to the characteristics of the zone,
- identify, protect and conserve places of European heritage significance and Aboriginal heritage and cultural significance,
- (g) to identify, protect, conserve and enhance natural assets.

### **Proponents Submission**

No comment

#### Staff Comment

The proposed development is for the conversion of an existing dwelling (formerly converted from a bank building) to a neighbourhood shop/café/ BYO outdoor dining/take away food & drink premise located at 49 Railway Parade Gravesend.

The proposed development will not impact on timber, mineral, soil, water nor areas of archaeological or heritage significance or high scenic or recreational value.

There are no known places of archaeological or heritage significance.

This is page number 26 of the minutes of the Community Services and Planning Committee held on Thursday 11 March 2021

Cla = i				

## Attachment 1 Attachments

Change of Use of an Existing Building from a Dwelling to a Neighbourhood Shop/Café/Take Away Food and Drink Premises

It is considered that the proposed development satisfactorily meets the aims of the GLEP.

#### 1.1.1 Land Use Definition

The proposed development is categorised as a mixed commercial development within the following definitions under the Gwydir Local Environment Plan 2013.

mixed use development means a building or place comprising 2 or more different land uses.

The land uses will include:

neighbourhood supermarket means premises the principal purpose of which is the sale of groceries and foodstuffs to provide for the needs of people who live or work in the local area.

Note—

See clause 5.4 for controls relating to the gross floor area of neighbourhood supermarkets.

Neighbourhood supermarkets are a type of **shop**—see the definition of that term in this Dictionary.

restaurant or cafe means a building or place the principal purpose of which is the preparation and serving, on a retail basis, of food and drink to people for consumption on the premises, whether or not liquor, take away meals and drinks or entertainment are also provided.

Note—

Restaurants or cafes are a type of **food and drink premises**—see the definition of that term in this Dictionary.

take away food and drink premises means premises that are predominantly used for the preparation and retail sale of food or drink (or both) for immediate consumption away from the premises.

Note—

Take away food and drink premises are a type of **food and drink premises**—see the definition of that term in this Dictionary.

#### Proponents Submission

No comment

#### Staff Comment

The proposed development meets the above land use definitions.

#### 1.1.2 **Z**oning

The proposed development site is located within the RU5 - Village zone under the Gwydir Local Environmental Plan 2013. Neighbourhood Shop/Café/Take away food and drink premise are permissible in this zone with consent.

The objective of the RU5 Village zone is:

This is page number 27 of the minutes of the Community Services and Planning Committee held on Thursday 11 March 2021

Chairman	
----------	--

## Attachment 1 Attachments

Change of Use of an Existing Building from a Dwelling to a Neighbourhood Shop/Café/Take Away Food and Drink Premises

 To provide for a range of land uses, services and facilities that are associated with a rural village.

#### Proponents Submission

No Comment

#### Staff Comment

The proposed development is categorised as local development in the RU5 Village zone under the GLEP and is permitted with Councils Development Consent.

The proposed development for the conversion of the existing dwelling into a neighbourhood shop/café/take away food & drink premise will involve the addition of a outdoor dining area, the erection or replacement of some boundary fences, internal building alteration (most which has be undertaken), the establishment of a BYO area and a packaged liquor sales area.

There are no existing and potentially valuable timber production areas or significant areas of native conservation on the property that will be impacted by the development. Access to mineral and other extractive materials will not be compromised. The proposed shed will be located on a previously cleared section of the facilities existing compound and will have minimal impact on trees and other vegetation. The proposed development is not located in an environmentally sensitive area. The proposal will utilise the existing water supply services. There are no known places, items and buildings of heritage significance either Aboriginal or European.

The proposal relates to urban development but is not expected to negatively impact the community for amenities or services but has the potential to add to the value and resilience to the local community. It is considered that the proposed development satisfactorily meets the above objectives of the RU5 Village zone.

#### 1.1.3 Relevant miscellaneous provisions under Part 5 of the GLEP

#### 1.1.3.1 Clause 5.4 Controls relating to miscellaneous permissible uses

### Clause 5.4(7) Neighbourhood Shops

If development for the purposes of a neighbourhood shop is permitted under this Plan, the retail floor area must not exceed 120 square metres.

#### Proponents Submission

No comment

#### Staff Comment

The site plan supplied by the proponent indicates that the area of retail floor space is 77 square metres (maximum retail sales area). As such the proposed development compliant with clause 5.4(7) of the Gwydir Local Environmental Plan 2013.

#### 1.1.3.1 Clause 5.10 Heritage Conservation

The objectives of this clause are as follows:

This is page number 28 of the minutes of the Community Services and Planning Committee held on Thursday 11 March 2021

## Attachment 1 Attachments

Change of Use of an Existing Building from a Dwelling to a Neighbourhood Shop/Café/Take Away Food and Drink Premises

- (a) To conserve the environmental heritage of Gwydir,
- (b) To conserve the heritage significance of heritage items and heritage conservation areas, including associated fabric, settings and views,
- (c) To conserve archaeological sites,
- (d) To conserve Aboriginal objects and Aboriginal places of heritage significance.

#### **Proponents Submission**

No comment

#### **Staff Comment**

The proposed site of the development is not listed in Schedule 5 of the GLEP or the NSW Heritage Register as a place of or item of Aboriginal or European or environmental heritage significance. Nor is the site the location of or in close proximity to any known Aboriginal heritage as confirmed by a search of the Aboriginal Heritage Information Management System (AHIMS) web service. As such this clause does not apply to the proposed development

#### 1.1.3.2 Clause 5.11 Bush fire hazard reduction

This clause relates to the carrying out of Bush Fire hazard reduction in accordance with the *Rural Fires Act 1997*.

#### **Proponents Submission**

No comment

#### Staff Comment

The proposed development site is not located within the currently identified Bush Fire Prone areas. However, even land locate outside critical bush fire areas can be affected by grass fires and the like, so it is sensible to implement fire mitigation measure in all areas of the Gwydir to protect life, animals and assets.

#### 1.1.4 Relevant additional local provisions under Part 6 of the GLEP

Clause 6.1 Earthworks

The objective of this clause is to ensure that earthworks for which development consent is required will not have a detrimental impact on environmental functions and processes, neighbouring uses, cultural or heritage items or features of the surrounding land.

#### **Proponents Submission**

No comment

#### Staff Comment

Any earthworks will be minimal and ancillary to the proposed development, as such will be assessed under this development and will not require an additional development consent.

This is page number 29 of the minutes of the Community Services and Planning Committee held on Thursday 11 March 2021

## Attachment 1 Attachments

Change of Use of an Existing Building from a Dwelling to a Neighbourhood Shop/Café/Take Away Food and Drink Premises

Clause 6.2 Flood planning

The objectives of this clause are as follows:

- (a) To minimise the flood risk to life and property associated with the use of land,
- (b) To allow development on land that is compatible with the land's flood hazard, taking into account projected changes as a result of climate change.
- (c) To avoid significant adverse impacts on flood behaviour and the environment.

#### **Proponents Submission**

No comment

#### Staff Comment

Council records confirm that flooding is not relevant to the subject site.

Clause 6.4 Essential services

Development consent must not be granted to development unless the consent authority is satisfied that any of the following services that are essential for the development are available or that adequate arrangements have been made to make them available when required:

- (a) The supply of water,
- (b) The supply of electricity,
- (c) The disposal and management of sewage,
- (d) Stormwater drainage or on-site conservation,
- (e) Suitable vehicular access.

## Proponents Submission

No comment

#### Staff Comment

It is considered that the proposed development has adequate availability to existing infrastructure, utilities and services.

## 1.2 Section 94 Development Contributions Plan No 1 - Traffic Generating Development (GDCP)

This plan was adopted in April 2011 and was developed to ensure the operation of Traffic Generating Development does not adversely impact on local roads and allow Council to assess the demand for road maintenance, repair and reconstruction arising from Traffic Generating Development.

The purpose of the plan is to:

- Provide an administrative framework under which specific public facilities strategies may be implemented and coordinated;
- To ensure the operation of Traffic Generating Development does not adversely impact on local roads. Assess the demand for road

This is page num	nber 30 of the minutes o	of the Community S	Services and Plan	ning Committee
held on Thursday	y 11 March 2021			

O				
( 'hairman				
Challilan	 	 	 	 

Change of Use of an Existing Building from a Dwelling to a Neighbourhood Shop/Café/Take Away Food and Drink Premises

- maintenance, repair and reconstruction arising from traffic generating development;
- To authorize the Council to impose conditions under section 94 of the Environmental Planning and Assessment Act 1979 when granting consent to development on land to which this plan applies;
- d. Provide a comprehensive strategy for the assessment, collection, expenditure accounting and review of development contributions on an equitable basis;
- To minimize any adverse environmental and social impacts in terms of noise and dust to residences, road users and other development in the vicinity;
- f. Enable Council to be both publicly and financially accountable in it's assessment and administration of this plan;
- To ensure that the existing community is not burdened by the costs of road works resulting from damage caused by heavy vehicles associated with the Traffic Generating Development;
- Demonstrate that the contributions have been set after due assessment for the likely needs and demands of the Traffic Generating Development in terms of access roads and their on-going maintenance;
- Justify the application of a levy for road works for each tonne of extracted/processed/produced material.

This plan applies to all Traffic Generating development and related operations that:-

- Require the use of road haulage vehicles to support the operation of the enterprise;
- Generate additional traffic movements above levels of traditional agricultural activities;
- Development which includes the following enterprises:-
  - > Wool Scouring Plants
  - Abattoirs
  - Rendering Plants
  - Saleyards
  - Wood or timber milling or processing works including wood preservation works
  - > Wineries or associated works
  - Warehouses
  - Light industry
  - Intensive Agricultural Enterprises
  - feedlots
  - poultry farms
  - piggeries
  - dairies
  - Composting Works
  - Transport Terminals
  - Grain Storage Complex
  - Feed mills
  - Extractive Industries
  - Mine
  - Rural Industry

This is page number 31 of the minutes of the Community Services and Planning Committee held on Thursday 11 March 2021

## Attachment 1 Attachments

Change of Use of an Existing Building from a Dwelling to a Neighbourhood Shop/Café/Take Away Food and Drink Premises

#### **Proponents Submission**

No Comment

#### Staff Comment

The proposed development is not considered a traffic generating development and therefore is not required to comply with the Gwydir Shire Council s94 Contribution Plan – Traffic Generating Development.

#### 1.3 Gwydir Local Strategic Planning Statement

The Gwydir Local Strategic Planning Statement identifies clear priorities for the Gwydir Shire that support and develop out local identity, values and opportunities. Short, medium and long-term actions have been developed to help deliver on these priorities and the Gwydir Shires vision for the future.

#### **Proponents Submission**

No Comment

#### Staff Comment

The proposed development is considered consistent with the values and objectives of the Gwydir Local Strategic Planning Statement. In particular, the proposed development aligns with the following "Key Theme/s" and "Planning Priorities":

- > Key Theme Thriving Localities
  - Planning Priorities Promote Business and Lifestyle Opportunities

#### 1.4 New England North West Regional Plan 2036

The New England North West Regional Plan 2036 is the blueprint that prepares the region to take advantage of any future opportunities to expand jobs, housing, education and health services to create a healthy and thriving regional communities supported by a vibrant and dynamic economy.

The plan is intended to guide the NSW Government's land use planning priorities and decisions to 2036. It is not intended to be a step-by-step approach to all land use planning. Rather, it provides an overarching framework to guide subsequent and more detailed land sue plans, development proposals and infrastructure funding decisions.

The Implementation Plan that accompanies this Plan includes Priority actions as well as medium and longer-term actions to coincide with populations and economic change.

Priorities for each council are set out in Local Government Narratives, which will guide further investigations and implementation.

#### **Proponents Submission**

No comment

This is page number	<sup>·</sup> 32 of the minutes of th	ne Community Serv	ices and Planning	Committee
held on Thursday 11	March 2021			

Chairman	 	 
Chairman	 	 

Attachment 1
Attachments

Change of Use of an Existing Building from a Dwelling to a Neighbourhood Shop/Café/Take Away Food and Drink Premises

#### **Staff Comment**

The proposed development is considered consistent with the objectives of the New England North West Regional Plan and the key priorities of the Gwydir Shire. In particular, the proposed development aligns with the following goal/s and priorities:

- > Attractive and thriving communities
  - o Strengthen community resilience

#### 1.5 State Legislative Requirements

#### 1.5.1 Environmental Planning and Assessment Act 1979 & Environmental Planning and Assessment Regulations 2000

The Environmental Planning and Assessment Act 1979 (EP&A Act) and the Environmental Planning and Assessment Regulations 2000 (EP&A Reg) provide for the framework and implementation for planning legislation in NSW. It is under this act and regulations that local councils prepare Local Environmental Plans (LEPs) and levy contributions on developers for the provision and maintenance of public amenities and services, which are used or required as a consequence of development. The EP&A Act also provides for State Environmental Planning Policies known as SEPPs.

#### **Proponents Submission**

No Comment

#### **Staff Comment**

The proposal before Council is not designated development.

Further, the proposal does not require approvals listed under Section 4.46 (formerly s91) of the *Environmental Planning and Assessment Act, 1979* and is therefore not classified as an integrated development.

Thus, it is determined that the proposed development is local development and is to be assessed and determined by Council.

#### 1.5.2 Environmental Planning and Assessment Regulation 2000

The Environmental Planning and Assessment Regulation 2000 requires that certain documents must accompany a development application. The provision of a Statement of Environmental Effects satisfies this requirement for local development.

#### Proponents Submission

No Comment

This is page number 33 of	the minutes of the Communit	y Services and Planning Committee
held on Thursday 11 Marc	h 2021	

Chairman	 	 	 	
Cnairman	 	 	 	

## Attachment 1 Attachments

Change of Use of an Existing Building from a Dwelling to a Neighbourhood Shop/Café/Take Away Food and Drink Premises

#### Staff Comment

A barely adequate Statement of Environmental Effects has been provided. The proposed development is considered compliant with the requirements of the Environmental Planning and Assessment Regulation 2000

#### 1.5.3 Liquor Act 2007

The objects of this Act are as follows:

- to regulate and control the sale, supply and consumption of liquor in a way that is consistent with the expectations, needs and aspirations of the community.
- to facilitate the balanced development, in the public interest, of the liquor industry, through a flexible and practical regulatory system with minimal formality and technicality,
- (c) to contribute to the responsible development of related industries such as the live music, entertainment, tourism and hospitality industries.

In order to achieve these objects, person/s exercising functions under this Act is required to have due regard for the following:

- the need to minimise harm associated with misuse and abuse of liquor (including harm arising from violence and other anti-social behaviour),
- the need to encourage responsible attitudes and practices towards the promotion, sale, supply, service and consumption of liquor,
- (c) the need to ensure that the sale, supply and consumption of liquor contributes to, and does not detract from, the amenity of community life.

#### **Proponents Submission**

No comment

#### Staff Comment

The proponent intends to apply for a Packaged Liquor Licence under Division 5(29) of the Liquor Act 2007. This means:

- the retail sale of liquor in sealed containers for consumption away from the premises.
- the sale of liquor by wholesale and to employees of the licensed premises.
- the sale or supply of liquor to customers or intending customers whilst on the licensed premises for the purpose of a tasting.

The supply of liquor is restricted to the standard trading period which are:

- Any day of the week, other than Sunday, 5am to midnight;
- For Sunday, 10am to 10pm.

In addition to the above prescribed hours, liquor cannot be supplied or sold on Restricted Trading Days, which are Good Friday and Christmas Day.

Where the sale of liquor forms part of another business activity (s30 of the Liquor Act 2007), as is the case with the proposed development, the following will apply:

This is page number 34 of the minutes of the Community Services and Planning Committee held on Thursday 11 March 2021

Chairman	 	 
Chairman	 	 

## Attachment 1 Attachments

Change of Use of an Existing Building from a Dwelling to a Neighbourhood Shop/Café/Take Away Food and Drink Premises

- Liquor may only be sold under the licence in an area of the licensed premises (the liquor sales area) that is adequately separated from those parts of the premises where other activities are carried out.
- That the principal activity of the liquor sales area must be the sale or supply of liquor for consumption away from the licensed premises.

Despite the above the Liquor Act 2007 considers the necessity for and restricts the types of premises that can be issued with a Packaged Liquor Licence under s31 which states:

- A packaged liquor licence must not be granted for premises that comprise a general store unless the Authority is satisfied that—
  - (a) In the neighbourhood of the premises concerned, no other take-away liquor service is reasonably available to the public and
  - (b) the grant of the licence would not encourage drink-driving or other liquor-related harm.
- (2) A packaged liquor licence must not be granted for premises comprising a service station or take-away food shop.
- (3) In this section
  - general store means a convenience store, mixed business shop, corner shop or milk bar that has a retail floor area of not more than 240 square metres and that is used primarily for the retail sale of groceries or associated small items.
  - service station means premises that are used primarily for the fuelling of motor vehicles involving the sale by retail of petrol, oil or other petroleum products.
  - take-away food shop means premises that are used primarily for the preparation and sale of food for immediate consumption away from the premises (whether or not food is also consumed on the premises).

The proponent has confirmed, that despite the restrictions mentioned above, the Local Area Liquor Licensing Sergeant has given verbal approval of the proposed developments layout and management strategies. The proponent is confident that a Package Liquor Licence will be obtained for part of the premises once development consent has been granted.

The BYO dining area of the proposed development does not fall under the Liquor Act 2007. Any conditions controlling the proposed developments BYO dining area and/or restrictions of hours of operation will be considered during the assessment of this application and be determined by Council. Taking into consideration any impacts on the surrounding residential and business environment, as well as the social and economic needs of the community and the greater public interest. This shall be discussed in greater detail later in this report.

The Draft Schedule of Condition (Attachment 2) will include a condition/s requiring the proponent met the necessary requirements of the Liquor Act 2007 and obtain a Packaged Liquor Licence prior to the sale or supply of any liquor from the premises.

#### 1.5.4 Food Act 2003 & Food Regulations 2015

The objects of this Act include the following:

This is page number 35 of the minutes of the Community Services and Planning Committee held on Thursday 11 March 2021

Chairman	
----------	--

## Attachment 1 Attachments

Change of Use of an Existing Building from a Dwelling to a Neighbourhood Shop/Café/Take Away Food and Drink Premises

- (a) to ensure food for sale is both safe and suitable for human consumption,
- (b) to prevent misleading conduct in connection with the sale of food,
- (c) to provide for the application in this State of the Food Standards Code.

#### **Proponents Submission**

No comment

#### Staff Comment

The Food Act 2003 requires compliance with the following:

s106B Food safety supervisors:

- (1) For the purposes of this Act, a food safety supervisor for premises is a person who:
  - holds a food safety supervisor certificate that has been issued within the immediately preceding period of 5 years, and
  - does not hold the position of food safety supervisor for any other premises or for a mobile catering business, and
  - (c) has the authority to supervise other persons handling food at, or from, the premises and to ensure that the handling is done safely.
- For the purposes of this Act, a food safety supervisor for a mobile catering business is a person who:
  - holds a food safety supervisor certificate that has been issued within the immediately preceding period of 5 years, and
  - does not hold the position of food safety supervisor for any other such business or for the premises of any other food business, and
  - (c) has the authority to supervise other persons handling food in the course of the carrying on of the business and to ensure that the handling is done safely.
- (3) A food safety supervisor certificate is a certificate stating that the person to whom it is issued is qualified to hold the position of a food safety supervisor for the purposes of this Act and that has been issued in accordance with the regulations by an approved training organisation or by another person or body prescribed by the regulations.
- (4) The regulations may make provision for or with respect to the issuing of food safety supervisor certificates, including the qualifications that a person must have to be issued with a food safety supervisor certificate.
- (5) Without limiting subsection (4), any such regulation may provide for the Food Authority to determine those qualifications or any aspect of those qualifications.
- (6) In making a determination in relation to qualifications, the Food Authority is to be satisfied that a person holding those qualifications will know how to recognise, prevent and alleviate the hazards associated with the handling of food.
- (7) Nothing in this Division prevents:
  - the proprietor of a food business from holding the position of food safety supervisor for premises so long as the proprietor complies with the requirements of subsection (1), or
  - (b) the proprietor of a mobile catering business from holding the position of food safety supervisor for the business so long as the proprietor complies with the requirements of subsection (2), or
  - more than one person holding the position of food safety supervisor in respect of particular premises or a mobile catering business.

This is page number 36 of the minutes of the Community Services and Planning Committee held on Thursday 11 March 2021

Chairman				

# Attachment 1 Attachments

Change of Use of an Existing Building from a Dwelling to a Neighbourhood Shop/Café/Take Away Food and Drink Premises

s106C Appointment of food safety supervisor for premises:

- (1) The proprietor of a food business must ensure that before any food to which this Division applies is processed and sold by retail on premises in the course of carrying on the business at least one food safety supervisor has been appointed for the premises.
- (2) The proprietor of a food business must ensure that at all times at which food to which this Division applies is processed and sold by retail on premises in the course of carrying on the food business there continues to be at least one person appointed as food safety supervisor for the premises.
- (3) It is a defence to a prosecution for an offence against subsection (2) if the proprietor of the food business concerned establishes that:
  - a person had been appointed as food safety supervisor for the relevant premises but had ceased to be appointed as food safety supervisor, and
  - (b) after that person had ceased to be so appointed and before the appointment (if any) of another person as food safety supervisor for the premises, food to which this Division applies was processed and sold by retail on the premises on not more than 30 days (whether or not consecutive).
- (4) This section does not apply to a food business that is a mobile catering business. Maximum penalty: 50 penalty units in the case of an individual and 100 penalty units in the case of a corporation.

s106G Inspection of food safety supervisor certificates:

- (1) If a person is appointed for the purposes of this Division as food safety supervisor for premises on which food to which this Division applies is processed and sold by retail in the course of carrying on a food business, the proprietor of the food business must ensure that a copy of the person's food safety supervisor certificate is kept on the premises and is produced for inspection on request by an authorised officer.
- (2) If a person is appointed for the purposes of this Division as food safety supervisor for a mobile catering business, the proprietor of the business must ensure that a copy of the person's food safety supervisor certificate is kept at the proprietor's business address and is produced for inspection on request by an authorised officer. Maximum penalty: 25 penalty units in the case of an individual and 50 penalty units in the case of a corporation.

The Food Act 2003 requires compliance with the following:

- s21 Compliance with Food Standards Code
- (1) A person must comply with any requirement imposed on the person by a provision of the Food Standards Code in relation to the conduct of a food business or to food intended for sale or food for sale.
- (2) A person must not sell any food that does not comply with a requirement of the Food Standards Code that relates to the food.
- (3) A person must not sell or advertise for sale any food that is packaged or labelled in a manner that contravenes a provision of the Food Standards Code.
- (4) A person must not sell or advertise for sale any food in a manner that contravenes a provision of the Food Standards Code.

This is page number :	37 of the minutes of the	<b>Community Services</b>	and Planning Committee
held on Thursday 11	March 2021		

# Attachment 1 Attachments

Change of Use of an Existing Building from a Dwelling to a Neighbourhood Shop/Café/Take Away Food and Drink Premises

(5) This section does not require compliance with a provision of the Food Standards Code in relation to the conduct of a food business that is primary food production unless a food safety scheme provides that the provision applies to the food business or to a class of food businesses that includes the food business concerned.

#### The Food Standards Code

(https://www.foodstandards.gov.au/code/Pages/default.aspx) has standards that are to be adhered to. The standards in the Australia New Zealand Food Standards Code are legislative instruments under the Legislation Act 2003.

The relevant sections for retail food businesses are PART 3.2 Food Safety Requirements Standard, 3.2.1 Food safety programs Standard, 3.2.2 Food safety practices and general requirements Standard and 3.2.3 Food premises and equipment

The food safety standard sets out the what to do, and the fit-out guide gives guidance on how to do it.

For the operation they will be subject to an annual inspection (this is based on the classification as a high risk business because of the use of potentially hazardous foods (foods that require temperature control)). They will also require a qualified Food Safety Supervisor be appointed and their certificate be on the premises.

The Draft Schedule of Condition (Attachment 2) will include a condition/s requiring the proponent met the necessary requirements of the Food Act 2003 and Food Safety Standards Code.

### 1.5.4 Protection of the Environment Operations Act 1997

The Protection of the Environment Operations Act 1997 prohibits any person form causing pollution of water or air, and provides penalties for pollution offences relating to water, are and noise.

The objects of the Protection of the Environment Operations Act 1997 are as follows:

- To protect, restore and enhance the quality of the environment in New South Wales, having regard to the need to maintain ecologically sustainable development,
- (b) To provide increased opportunities for public involvement and participation in environment protection,
- To ensure that the community has access to relevant and meaningful information about pollution,
- (d) To reduce risks to human health and prevent the degradation of the environment by the use of mechanisms that promote the following:
  - i. Pollution prevention and cleaner production,
  - The reduction to harmless levels of the discharge of substances likely to cause harm to the environment.
  - iii. The elimination of harmful wastes,
  - The reduction in the use of materials and the re-use or recycling of materials.
  - v. The making of progressive environmental improvements, including the reduction of pollution at source,
  - vi. The monitoring and reporting of environmental quality on a regular basis

This is page number	38 of the minutes of the	e Community Services	and Planning Co	mmittee
held on Thursday 11	March 2021			

Chairman	 	 
Chairman	 	 

- To rationalize, simplify and strengthen the regulatory framework for environment protection,
- To improve the efficiency of administration of the environment protection legislation,
- (g) To assist in the achievement of the objectives of the Waste Avoidance and Resource Recovery Act 2001.

## **Proponents Submission**

No comment

#### Staff Comment

The proposed development does not appear as a Scheduled Activity under Schedule 1 Schedule 1 of the Protection of the Environment Operations Act 1997 and therefore is not required to be licenced under this act.

#### 1.6 State Environmental Planning Policies

The proposal before Council is subject to the following relevant State Environmental Planning Policies (SEPP):

SEPP	Compliance	Comment
SEPP 19 — Bushland in Urban Areas	Not Applicable  ⊠  Applicable □	The SEPP aims to protect and preserve bushland within the urban areas because of its value to the community as part of the natural heritage, its aesthetic value, and its value as a recreational, educational and scientific resource.
SEPP 21 – Caravan Parks	Not Applicable ⊠ Applicable □	The SEPP ensures that where caravan parks or camping grounds are permitted under an environmental planning instrument, movable dwellings, as defined in the Local Government Act 1993, are also permitted.
SEPP 33 — Hazardous and Offensive Development	Not Applicable ⊠ Applicable □	The SEPP provides considerations for consent for hazardous & offensive development.
SEPP 36 – Manufactured Homes Estates	Not Applicable ⊠ Applicable □	The SEPP helps establish well-designed and properly serviced manufactured home estates in suitable locations.
SEPP 47 – Moore Park Showground	Not Applicable ⊠	Applies to the land shown edged heavy black on the map marked "Moore Park Showground Amendment No 1."
SEPP 50 Canal Development	Not Applicable ⊠ Applicable □	This SEPP bans new canal estates from the date of gazettal, to ensure coastal and aquatic environments are not affected by these developments.
SEPP 55 — Remediation of Land	Not Applicable  ☐  Applicable ☒  Comment	This SEPP applies to land across NSW and states that land must not be developed if it is unsuitable for a proposed use because of contamination.  See Section 1.6.1 of this report.

This is page number 39 of the minutes of the Community Services and Planning Committee held on Thursday 11 March 2021

SEPP 64 —	Not Applicable	The SEPP aims to ensure that outdoor
Advertising and	$\boxtimes$	advertising is compatible with the desired amenity
Signage	Applicable □	and visual character of an area, provides effective
		communication in suitable locations and is of
		high-quality design and finish.
SEPP 65 — Design	Not Applicable	The SEPP relates to residential flat development
Quality of		across the state through the application of a
Residential Flat	Applicable □	series of design principles. Provides for the
Development		establishment of Design Review Panels to provide independent expert advice to councils on
		the merit of residential flat development.
SEPP 70 -	Not Applicable	This SEPP identifies that there is a need for
Affordable Housing	Not Applicable	affordable housing across the whole of the
(Revised Schemes)	_	State and describes the kinds of households for
(Itariada dallallida)	Applicable □	which affordable housing may be provided and
		makes a requirement with respect to the
		imposition of conditions relating to the provision
		of affordable housing.
Aboriginal Land	Not Applicable	This SEPP provides for development delivery
2019		plans for areas of land owned by Local
	Applicable □	Aboriginal Land Councils to be considered
		when development applications are
		considered, and declares specified
		development carried out on land owned by
		Local Aboriginal Land Councils to be regionally
Affordable Rental	Not Applicable	significant development.
Housing 2009	Not Applicable ⊠	The SEPP provides for an increase in the supply and diversity of affordable rental and
Housing 2009	_	social housing in NSW.
5 " "	Applicable □	
Building Sustainability	Not Applicable ⊠	The SEPP provides for the implementation of BASIX throughout the State.
Index: BASIX 2004	_	BASIX tilloughout the State.
	Applicable □	T: 0500
Coastal	Not Applicable	This SEPP promotes an integrated and co- ordinated approach to land use planning in the
Management 2018		coastal zone in a manner consistent with the
	Applicable □	objects of the Coastal Management Act 2016.
		including the management objectives for each
		coastal management area.
Concurrences 2018	Not Applicable	This SEPP allows the Planning Secretary to act
	$\boxtimes$	as a concurrence authority.
Educational	Not Applicable	This SEPP facilitates the effective delivery of
Establishments and		educational establishments and early education
Child Care	Applicable □	and care facilities across the state.
Facilities 2017	· · ·	
Exempt and	Not Applicable	The SEPP provides exempt and complying
Complying		development codes that have State-wide
Development Codes 2008	Applicable □	application, identifying, in the General Exempt Development Code, types of development that
Coues 2008		are of minimal environmental impact that may
		be carried out without the need for
		development consent; and, in the General
		Housing Code, types of complying
		development that may be carried out in
		accordance with a complying development
		certificate.
Gosford City Centre	Not Applicable	This SEPP applies to the Gosford City Centre.
2018	$\boxtimes$	
Housing for	Not Applicable	The SEPP aims to encourage provision of
Seniors or People	$\boxtimes$	housing for seniors, including residential care

This is page number 40 of the minutes of the Community Services and Planning Committee held on Thursday 11 March 2021

with a Disability	Applicable □	facilities. The SEPP provides development
2004	· ·	standards.
Infrastructure 2007	Not Applicable  ☐  Applicable ☑	The SEPP provides a consistent approach for infrastructure and the provision of services across NSW, and to support greater efficiency in the location of infrastructure and service facilities.
	Comment	See Section 1.6.2 of this report
Koala Habitat Protection 2019	Not Applicable  □ Applicable ☑  Comment	This SEPP applies to land within local government areas as listed in Schedule 1 of the SEPP and is not a National Park or Forestry Reserve or a Biodiversity Conservation Stewardship site. The SEPP encourages the conservation and management of natural vegetation areas that provide habitat for koalas to ensure permanent free-living populations will be maintained over their present range.  See Section 1.6.3 of this report
		,
Kosciuszko National Park – Alpine Resorts 2007	Not Applicable ⊠	This SEPP applies to part of Kosciuszko national park, and to Kosciuszko Road and the Alpine Way. The part of Kosciuszko Park to which the policy applies is the land described as the ski resort area in Part 8A of Schedule 6 to the Act.
Kurnell Peninsula 1989	Not Applicable ⊠	This SEPP applies to land within the Shire of Sutherland, known as Kurnell Peninsula, and adjacent waterways.
Mining, Petroleum Production & Extractive Industries 2007	Not Applicable ⊠ Applicable □	The SEPP aims to provide proper management of mineral, petroleum and extractive material resources and ESD.
Miscellaneous Consent Provisions 2007	Not Applicable ⊠ Applicable □	This SEPP provides for the erection of temporary structures and the use of places of public entertainment while protecting public safety and local amenity.
Penrith Lakes Scheme 1989	Not Applicable ⊠	This SEPP applies to the land shown edged heavy black on the structure plan relating to Penrith Lakes.
Primary Production and Rural Development 2019	Not Applicable  ⊠  Applicable □	This SEPP facilitates the orderly economic use and development of lands for primary production; reduce land use conflict and sterilisation of rural land.
State and Regional Development 2011	Not Applicable ⊠ Applicable □	This SEPP identifies development that is State significant development or State significant infrastructure and critical State significant infrastructure and to confer functions on joint regional planning panels to determine development applications.
State Significant Precincts 2005	Not Applicable ⊠ Applicable □	This SEPP facilitates the development, redevelopment or protection of important urban, coastal and regional sites of economic, environmental or social significance to the State so as to facilitate the orderly use, development or conservation of those State significant precincts for the benefit of the State, and facilitates service delivery outcomes for a range of public services and to provide for the development of major sites for a public purpose or redevelopment of major sites no longer appropriate or suitable for public purposes.

This is page number 41 of the minutes of the Community Services and Planning Committee held on Thursday 11 March 2021

Sydney Drinking Water Catchment 2011	Not Applicable ⊠ Applicable □	This SEPP provides for healthy water catchments that will deliver high quality water while permitting compatible development.
Sydney Region Growth Centres 2006	Not Applicable ⊠	This SEPP co-ordinates the release of land for residential, employment and other urban development in the Orth West Growth Centre, the South West Growth Centre and the Wilton Growth Area.
Three Ports 2013	Not Applicable ⊠	This SEPP provides a consistent planning regime for the development and delivery of infrastructure on land in Port Botany, Port Kembla and the Port of Newcastle
Urban Renewal 2010	Not Applicable ⊠ Applicable □	This SEPP establishes the process for assessing and identifying sites as urban renewal precincts, and facilitates the orderly and economic development and redevelopment of sites in and around urban renewal precincts,
Vegetation in Non- Rural Areas 2017	Not Applicable ⊠ Applicable □	This SEPP protects the biodiversity values of trees and other vegetation in non-rural areas of the State, and to preserves the amenity of non-rural areas of the State through the preservation of trees and other vegetation.
Western Sydney Employment Area 2009	Not Applicable ⊠	This SEPP protects and enhances the land known as the Western Sydney Employment Area for employment purposes.
Western Sydney Parklands 2009	Not Applicable ⊠	This SEPP puts in place planning controls that will enable the Western Sydney Parklands Trust to develop the Western Parklands into a multi-use urban parkland for the region of western Sydney

The proposed development has been assessed in relation to the objectives and provisions of these SEPPs.

## 1.6.1 SEPP 55 - Remediation of Land

The object of this Policy is to provide for a State-wide planning approach to the remediation of contaminated land.

In particular, this Policy aims to promote the remediation of contaminated land for the purpose of reducing the risk of harm to human health or any other aspect of the environment—

- by specifying when consent is required, and when it is not required, for a remediation work, and
- (b) by specifying certain considerations that are relevant in rezoning land and in determining development applications in general and development applications for consent to carry out a remediation work in particular, and
- by requiring that a remediation work meet certain standards and notification requirements.

### **Proponents Submission**

No Comment

This is page number 42 of the minutes of the Community Services and Planning Committee held on Thursday 11 March 2021

# Attachment 1 Attachments

Change of Use of an Existing Building from a Dwelling to a Neighbourhood Shop/Café/Take Away Food and Drink Premises

#### Staff Comment

This State Policy is required to be considered in the processing and determination of development applications.

The purpose of this policy is to provide a state-wide planning approach to the remediation of land. In particular, this policy aims to promote the remediation of contaminated land for the purposes of reducing the risk of harm to human health or other aspects of the environment.

In accordance with clause 7 of SEPP 55, following a search of Council records, the subject land is not identified as being potentially contaminated and is considered to be suitable for the intended use. The requirements of the SEPP are therefore satisfied.

It is considered that assessment under the SEPP has been complied with.

#### 1.6.2 SEPP Koala Habitat Protection 2019

This Policy aims to encourage the proper conservation and management of areas of natural vegetation that provide habitat for koalas to ensure a permanent free-living population over their present range and reverse the current trend of koala population decline—

- (a) by requiring the preparation of plans of management before development consent can be granted in relation to areas of core koala habitat, and
- (b) by encouraging the identification of areas of core koala habitat, and
- by encouraging the inclusion of areas of core koala habitat in environment protection zones.

### **Proponents Submission**

No Comment

## Staff Comment

The site of the proposed development has been previously cleared of all trees as a part of the existing use of the site being a residential allotment consisting a dwelling and detached garage.

The draft Schedule of conditions attached at Attachment 2 will include conditions to restrict the removal of vegetation where necessary

## 1.7 Federal Legislation

## 1.7.1 Environmental Protection and Biodiversity Conservation Act 1997 (EPBC Act)

The object of this act are:

- to provide for the protection of the environment, especially those aspects of the environment that are matters of national environmental significance; and
- to promote ecologically sustainable development through the conservation and ecologically sustainable use of natural resources; and
- (c) to promote the conservation of biodiversity; and

This is page number 43 of	the minutes of the	Community Service	es and Planning	Committee
held on Thursday 11 March	າ 2021			

Chairman	 	 
Chairman	 	 

# Attachment 1 Attachments

Change of Use of an Existing Building from a Dwelling to a Neighbourhood Shop/Café/Take Away Food and Drink Premises

- (ca) to provide for the protection and conservation of heritage; and
- to promote a co-operative approach to the protection and management of the environment involving governments, the community, land-holders and indigenous peoples; and
- to assist in the co-operative implementation of Australia's international environmental responsibilities; and
- (f) to recognise the role of indigenous people in the conservation and ecologically sustainable use of Australia's biodiversity; and
- (g) to promote the use of indigenous peoples' knowledge of biodiversity with the involvement of, and in co-operation with, the owners of the knowledge.

### **Proponents Submission**

No comment

#### **Staff Comment**

The EPBC Act commenced on 16<sup>th</sup> July 2000. The EPBC Act includes the assessment and approvals system for actions that have a significant impact on:

- · matters of National Environmental Significance (NES); and
- the environment on Commonwealth land.

Should an action be determined to likely have a significant impact, an approval from the Commonwealth Minister for the Environment and Heritage is required.

The EPBC identifies seven matters of national environmental significance being:

- World Heritage properties;
- National Heritage places
- 3. RAMSAR wetlands of international significance;
- National listed threatened species and ecological communities;
- listed migratory species;
- 6. Commonwealth marine areas; and
- Nuclear actions

The Environmental Assessment identified that no NES matters or Commonwealth land are likely to be impacted by the proposal and therefore an approval from the Commonwealth Minister is not required.

It is considered that assessment under the Act has been complied with.

2. S4.15 (1) (a) (ii) Any draft environmental planning instrument that is or has been placed on public exhibition and details of which have been notified to the consent authority

No draft environmental planning instrument is applicable to the development application.

3. S4.15 (1) (a) (iii) Any Development Control Plan (DCP)

There are no DCP's which are applicable to the proposal.

This is page number 44 of the minutes of the	Community Services	and Planning Committee
held on Thursday 11 March 2021	-	-

Chairman	 	 
Chairman	 	 

# Attachment 1 Attachments

Change of Use of an Existing Building from a Dwelling to a Neighbourhood Shop/Café/Take Away Food and Drink Premises

4. S4.15 (1) (b) The likely impacts of the development, including environmental impacts on both the natural and built environments, and social and economic impacts on the locality

So as to comment on the likely impacts of the proposal, the following matters have been considered:

#### 4.1 Access, Transport and Traffic

#### **Proponents Submission**

- · Access available from front of property (directly from footpath).
- Local traffic movements will increase, the main increase will be locals.
- Traffic will be consistent with main highway which is already busy.
- · Requesting culvert to allow access from rear lane.
- · No onsite customer parking available
- . Up to 3 staff vehicles will park onsite
- · Delivery of groceries and stock several times per week

#### Staff Comment

The proposed development has frontage to Railway Parade which is the section of the Gwydir Highway that runs through the village of Gravesend. This section of the highway consists of a generous pavement area of approximately 21 metres wide, which provides ample area for unobstructed two-way traffic as well as parking on both sides of the road.

The use of the existing on-street parking by patrons of the proposed development is considered acceptable.

The proponent has requested that rear lane access be established for use by employees and possibly service providers. The proponent indicates that previous discussions with a council member has suggested that the construction of a piped rear lane all weather access shall be funded Council.

Parking for employees on site will need to be located away from the properties existing onsite sewerage system which consists of a septic tank and disposal area.

The Draft Schedule of Condition (Attachment 2) will include conditions where necessary

### 4.2 Utilities and Services

## **Proponents Submission**

No Comment

### Staff Comment

The proposed development has existing access to an electricity supply, is connected to the Gravesend mains water supply and has an existing onsite sewerage management system, as well as being within a landline and mobile telecommunications area.

This is page number 45 of the minutes of the Community Services and Planning Committee held on Thursday 11 March 2021

Chairman	

# Attachment 1 Attachments

Change of Use of an Existing Building from a Dwelling to a Neighbourhood Shop/Café/Take Away Food and Drink Premises

Any adjustments to the existing electrical and telecommunications supply shall be carried out at the proponent's expense and in accordance with the service providers requirements.

Any adjustments to the existing mains water supply connection and/or onsite water lines and/or existing onsite sewerage management system (consisting of a septic tank and underground disposal area) shall be carried out at the proponent's expense, by a licensed plumber and in accordance with Council's requirements under an approval obtained by the proponent under s68 of the Local Government Act 1993. The s68 approval shall be sort by the proponent prior to the commencement of any works.

The Draft Schedule of Condition (Attachment 2) will include conditions where necessary.

## 4.3 Heritage and Archaeological

#### **Proponents Submission**

No Comment

#### Staff Comment

The proposal is not in the vicinity of any heritage items in accordance with Council's Local Environmental Plan or under State or Federal Legislation. Nor has any heritage of aboriginal significance being identified within the proposed development site or within the surrounding area according to a search of the Aboriginal Heritage Information Management System website. The consultants found no items of Archaeological or Heritage during the site inspection on the property.

The Draft Schedule of Condition (Attachment 2) will include conditions where necessary.

### 4.5 Land Use Conflict - Noise and Privacy

## Proponents Submission

Construction of an 1800mm high corrugated iron fence on the eastern boundary will take place. This was not included in the initial DA as a DA is not required for this

Further to the above recommendation, we could instead construct a 2100mm high corrugated fence to further negate any privacy and noise concerns.

There's already an 1800mm high corrugated iron fence on the western boundary. There will be no window on the western side of the building.

The BYO facility would not be operational until 10am, even though permission is sought to have Trading Hours from 5am -10pm. The proposed hours area allowing us to trade during seasonal periods throughout the year i.e. harvest, planting and daylight savings. Our hours of trade will fall between the different regulated noise control times. Our understanding is that the noise control limits do not apply to persons sitting in an outdoor dining space.

This is page number 46 of the minutes of the Community Services and Planning Committee held on Thursday 11 March 2021

Chairman
----------

# Attachment 1 Attachments

Change of Use of an Existing Building from a Dwelling to a Neighbourhood Shop/Café/Take Away Food and Drink Premises

#### Staff Comment

#### Noise

Offensive noise can be considered in three ways, being:

- Audibility
- Duration
- · Inherent offensive characteristics

Offensive Noise is defined under the Protection of the Environment Operations Act 1997 (POEO) as noise:

- that, by reason of its level, nature, character or quality, or the time at which it is made, or any other circumstances;
  - is harmful to (or is likely to be harmful to) a person who is outside the premises from which it is emitted, or
  - ii. interferes unreasonably with (or is likely to interfere unreasonably with) the comfort or repose of a person who is outside the premises from which it is emitted, or
- that is of a level, nature, character or quality prescribed by the regulations or that is made at a time, or in other circumstances, prescribed by the regulations.

A noise assessment is an examination of the nature and characteristics of a noise. It may involve verifying aural factors such as:

- · the location of the noise source
- · its audibility at certain locations
- · the time the noise is made and its duration
- its characteristics
- · the reported effect it has on people

Time restrictions when noise should not be heard in a habitable room in a neighbour's residence are as follows:

- Power tools and equipment before 8am and after 8pm on Sundays and public holidays, before 7am and after 8pm on any other day.
- Musical instruments and electrically amplified sound equipment before 8am and after midnight on any Friday, Saturday or the day immediately before a public holiday, before 8am and after 10pm on any other day.
- Air conditioners and heat pump water heaters before 8am and after 10pm on weekends and public holidays, before 7am and after 8pm pm any other day.
- Motor Vehicles (except when entering or leaving residential premises) before 8am and after 8pm on weekends and public holidays, before 7am and after 8pm pm any other day.
- Refrigeration units fitted on motor vehicles before 8am and after 8pm on weekends and public holidays, before 7am and after 8pm on any other day.

It is important to note that an article or activity may cause offensive noise at any time of the day or night even if it occurs at a time when the use of the article or activity is permitted to be audible under the Noise Control Regulation.

This is page number 47 of the	minutes of the Community	/ Services and Planninզ	g Committee
held on Thursday 11 March 20	)21		

Chairman	
----------	--

The noise- sensitive land use at which noise from a development can be heard are assigned a residential receiver noise category. The following table was taken from EPA's "Noise Policy for Industry", October 2017, and lists the types of receivers and their typical existing background noise levels:

Receiver category	Typical planning zoning – standard instrument*	Typical existing background noise levels	Description
Rural residential	RU1 – primary production RU2 – rural landscape RU4 – primary production small lots R5 – large lot residential E4 – environmental living	Daytime RBL <40 dB(A) Evening RBL <35 dB(A) Night RBL <30 dB(A)	Rural – an area with an acoustical environment that is dominated by natural sounds, having little or no road traffic noise and generally characterised by low background noise levels. Settlement patterns would be typically sparse.  Note: Where background noise levels are higher than those presented in column 3 due to existing industry or intensive agricultural activities, the selection of a higher noise amenity area should be considered.
Suburban residential	RU5 – village RU6 – transition	Daytime RBL<45 dB(A) Evening RBL<40 dB(A)	Suburban – an area that has local traffic with characteristically intermittent traffic flows or with some limited commerce or industry. This area often has the
	R2 – low density residential R3 – medium density residential E2 – environmental conservation E3 – environmental management	Night RBL <35dB(A)	following characteristic: evening ambient noise levels defined by the natural environment and human activity.
Urban residential	R1 – general residential R4 – high density residential B1 – neighbourhood centre (boarding houses and shop-top housing) B2 – local centre (boarding houses) B4 – mixed use	Daytime RBL> 45 dB(A) Evening RBL> 40 dB(A) Night RBL >35 dB(A)	Urban – an area with an acoustical environment that:  • is dominated by 'urban hum' or industrial source noise, where urban hum means the aggregate sound of many unidentifiable, mostly traffic and/or industrial related sound sources.  • has through-traffic with characteristically heavy and continuous traffic flows during peak periods.  • is near commercial districts or industrial districts.  • has any combination of the above.

Notes: "As cited in Standard Instrument – Principal Local Environmental Plan, New South Wales Government, Version 15 August 2014. RBL = rating background noise level.

Please note the words Daytime, Evening and Night refers to the following:

- Daytime is the period from 7am to 6pm (Monday to Saturday) and 8am to 6pm (Sundays and public holidays);
- Evening is the period from 6pm to 10pm
- Night is the period from 10pm to 7am (Monday to Saturday) and 10pm to 8am (Sundays and public holidays).

The proposed development is located within the RU5 Village zone and therefore is considered within the Suburban residential receiver category (see table above) in which the assigned Rating Background Noise Levels (RBL) are:

Daytime RBL - <45dB(A)</li>

This is page number 48 of the minutes of the Community Services and Planning Committee held on Thursday 11 March 2021

- Evening RBL <40dB(A)</li>
- Night RBL <35dB(A)</li>

The intrusive noise level for the proposed development is determined by the addition of 5bD to the RBL above, so noise levels for the proposed development will become intrusive at the following levels:

- Daytime RBL 50dB(A)
- Evening RBL 45dB(A)
- Night RBL 40dB(A)

In the absence of a noise assessment for the proposed development the EPA "Noise Guide for Local Government" (May 2013) recommends using the following checklist to assess whether the predicted noise from the proposed development may be considered offensive:

 Is the noise load in an absolute sense? Is it loud relative to other noise in the area?

The types emanating from the outdoor dining area will generally include conversations between patrons, children, the sounds of eating and serving meals and cleaning. These types of sounds are generally low in frequency and tone. It is considered that the noise load will not be loud relative to other noise in the area.

2. Does the noise include characteristics that make it particularly irritating?

From time to time noise levels may increase to irritating levels eg children crying/playing, breakages and use of noisy cleaning equipment. However, these noises are short in duration and are not generally constant in nature.

3. Does the noise occur at times when people expect to enjoy peace and quiet?

The operating times proposed by the proponent are 5am to 10pm. However, the proponent has stated that in reality the normal operating hours may be 7am to 6pm Monday to Friday with even shorter hours on the weekend. The proponent has advised Council of the maximum daily hours to cover the occasions when extend opening hours may be used to provide to take advantage of harvest, planting, social occasions and daylight savings. Whether the proposed development is to operate for the maximum hours (5am to 10pm) or normal hours (7am to 6pm) then it is assumed that noise would reasonably occur at times when people at surrounding residents would expect to enjoy peace and quiet. Such as after work, during the evening and early morning, on the weekend and public holidays.

4. Is the noise atypical of the area?

The proposed development is located between a residence and a mixed business/residential use property. Both of the adjoining residences are occupied and a present the neighbouring business premise is unoccupied. The part of the proposed development that is not representative of the surrounding area is the proposed BYO outdoor dining area. Although this

This is page number 49 of the minutes of the Community Services and Planning Committee held on Thursday 11 March 2021

part of the proposed development is atypical of the area it is expected that restricting its hours of operation and the erection of a solid fence will mitigate any noise disturbance to acceptable levels.

5. Does the noise occur often?

At present the proponent would like approval to operate the neighbourhood store/café/take-away food and drink premise from 5am to 10pm seven days per week. Based on this the noise has the potential to occur on continuous basis throughout the year.

6. Are a number of people affected by the noise (Only one person needs to be affected by the noise for it be deemed offensive)?

If the noise from the BYO outdoor dining area is to affect anyone it will be the detached residence located behind the closed business premise at 51 Railway Parade and the residence at 47 Railway Parade, Gravesend.

The residence at 47 Railway Parade will be shielded from any direct noise emanating from the BYO Outdoor Dining area by an existing 1800mm corrugated fence and the existing building at 49 Railway Parade (the proposed neighbourhood shop/café/take-away food & drink premise). The detached residences at 51 Railway Parade is located approximately 9-10 metres from the proposed BYO Outdoor Dining area and will be most impacted by noise from this area. As seen in the figure below.



The proponent proposes to erect a 1800mm corrugated iron fence along the boundary between 49 and 51 Railway Parade and is prepared to go to a height of 2100mm if approval for this height is granted. The fence will provide a level of noise dampening and privacy for the residence at 51 Railway Parade.

This is page number 50 of the minutes of the Community Services and Planning Committee held on Thursday 11 March 2021

# Attachment 1 Attachments

Change of Use of an Existing Building from a Dwelling to a Neighbourhood Shop/Café/Take Away Food and Drink Premises

Restricting the maximum operating hours of the premises to 7am to 9pm from Monday to Saturday and 8am to 8pm on Sundays and Public Holidays will also provide the surrounding residences with some relief from noise impacts in those sensitive hours early in the morning and late in the evening.

Should the fence and restricted operating hours prove to be insufficient to mitigate the noise than solid privacy screens along the eastern and south sides of the BYO Dining area and/or the planting of a vegetation screen along the eastern boundary line could be used to further control noise emissions.

### Privacy

The proponent's intention to erect a 31.82m² deck to the eastern side of the existing building to facilitate outdoor dining will likely impact the privacy of the residents occupying the existing detached dwelling at 51 Railway Parade, Gravesend. The distance between the two will be approximately 9-10 metres. As shown above in Figure 1 the detached dwelling at 51 Railway Parade is located behind the existing unoccupied shop building. As the proposed deck will be raised to the floor level of the existing building at 49 Railway Parade an element of overlooking may be experienced by the residents of the dwelling.

To mitigate this impact the proponent is proposing to erect a 1800mm solid corrugated fence along the adjoining boundary. A fence of this nature and height may be erected from behind the building line without approval under Subdivision 17 "Fencing (certain residential zones and Zone RU5)" under the SEPP (Exempt and Complying Development Codes) 2008. Should the height of the fence proved to be insufficient to minimise the overlooking impacts, the proponent is willing to erect a 2100mm solid corrugated fence instead. However, this will need approval due to its height, if this is necessary, the proponent is seeking consent from Council as a part of this assessment.

It is not expected that the residential building on the western side of the proposed development site (47 Railway Parade) will experience significant privacy impacts as the proposed BYO outdoor dining area is located, in its entirety, on the other side of the building at 51 Railway Parade nor will any windows overlook the dwelling at 47 Railway Parade as there are no windows along the western side from building at 51 Railway Parade.

A site inspection was carried out on the 4 March 2021 to assess the likely privacy impacts and whether or not the fence will need to be 1800mm or 2100mm high. It is concluded that a 1800mm fence will be sufficient to address any overlooking impacts.

## 4.6 Flora and Fauna

**Proponents Submission** 

No Comment

Staff Comment

This is page number 51 of the minutes of the Community	y Services and Planning Committee
held on Thursday 11 March 2021	

# Attachment 1 Attachments

Change of Use of an Existing Building from a Dwelling to a Neighbourhood Shop/Café/Take Away Food and Drink Premises

The Statement of Environmental Effects contains a satisfactory assessment of the flora, fauna and ecological communities within and surrounding the site and the proposed development potential impacts. No further impacts are expected.

Additionally, that the Draft Schedule of Conditions include restriction on the further removal of vegetation.

## 4.7 Water Supply

## **Proponents Submission**

No Comment

#### Staff Comment

The proposed development has an existing connection to the Gravesend mains water supply. Any onsite plumbing works undertaken by the proponent in relation to the water, sewerage and stormwater drainage will need prior approval under s68 of the Local Government Act 1993. Conditions controlling alterations to onsite plumbing and the movement of stormwater across the property will be included in the draft consent conditions if necessary.

### 4.8 Waste Disposal

### **Proponents Submission**

What types of waste will be generated?

General food waste, food packaging and boxes.

How will waste be disposed of and the frequency of disposal?

Via Council rubbish collection and local refuse tip.

How will waste be stored onsite?

In Council supplied wheelie bins

### Staff Comment

Waste produced from the use of the proposed development can be stored onsite using the Council owned wheelie bins supplied to the property which are collected weekly as a part of Council's waste contract. Alternatively, the proponent may deliver waste directly to the Gravesend Waste Recovery Centre.

In addition, sorted building waste can also be delivered to the Gravesend Waste Recovery Centre.

Draft conditions have been included to manage and monitor the storage and application of waste materials onsite.

## 4.9 Land Contamination

## **Proponents Submission**

This is page number 52 of the minutes of	f the Community Serv	vices and Planning	Committee
held on Thursday 11 March 2021	-	_	

Attachment 1
Attachments

Change of Use of an Existing Building from a Dwelling to a Neighbourhood Shop/Café/Take Away Food and Drink Premises

No Comment

#### **Staff Comment**

Historically the proposed development site has been vacant village land and the site of a bank building (1957), which was then converted to a dwelling (1980). The previous uses of the development site are not generally associated with the types of use or industries that typically generate or are likely to have contaminated

A search of Council records and the Contaminated Land Register have not listed the property as a site that has be identified as being contaminated or of possible contamination or a site that has been previously remediated.

It is concluded that the site is not considered a contaminated land site.

#### 4.10 Visual Amenity

#### **Proponents Submission**

Located on main thoroughfare through village. Existing building and consistent with neighbouring buildings.

#### Staff Comment

The proposed development shall not substantially change the style of the front façade of the existing building. However, the proponent is proposing to erect a balustrade around the proposed deck (proposed BYO Dining area), which includes a gated accessibility ramp from the footpath onto the deck and will be highly visible from the street.

In addition, the proponent also proposed to place an ice unit accessible from the footpath but located within the property, surrounded by a 1800mm fence. This will be visible from the street and footpath.

There may also be the intention to erect a fence (with a gate located adjacent to the existing kerb layback and between the proposed deck and proposed ice unit enclosure) along the remainder of the boundary, however accept from what is shown on the on the Proposed Floor Plan there is little detail of what this will look like. It is possible that this part of the fence will be similar to the deck balustrading. It is assumed that this part of the fence will comply with the requirements of Subdivision 17 "Fencing (certain residential zones and Zone RU5)" under the SEPP (Exempt and Complying Development Codes) 2008.

Business signage shall adorn the front fascia of the building along with promotional flags secured to the front of the building.

It is not expected the proposed alterations and additions to the existing building will not negatively impact the existing streetscape or be out of character for the village of Gravesend, nor create any negative visual amenity impacts.

### 4.11 Natural and Technological Hazards

This is page number 53 of the minutes of the	Community Services	and Planning Committee
held on Thursday 11 March 2021	-	_

# Attachment 1 Attachments

Change of Use of an Existing Building from a Dwelling to a Neighbourhood Shop/Café/Take Away Food and Drink Premises

## **Proponents Submission**

No Comment

#### Staff Comment

A search of Council records did not identify the proposed development site as being located within a flood prone or bushfire prone areas. Nor did the search identify any geological issues, salinity or acid sulphate soils. The proposed development site is not impacted by any known aboriginal and/or non-aboriginal heritage, nor has any endangered flora, fauna or ecological communities be found to be located at the site. It is determined that the proposed development site is not impact by any known natural and/or technological hazards.

### 4.12 Social and Economic Impact in the Locality

#### **Proponents Submission**

What are the likely social effects of the proposal?

- . Increase employment opportunities (2 full time, with 1 part time if needed)
- Cater to all demographics in the community.
- · Facility available for community engagement and meetings.
- Provide grocery lines, fresh bread, eggs, fruit & veg, light meals, prepared beverages, gifts & wares, take away food and take away alcohol.
- Our application for a licensed / BYO premises came about as a result of
  continued community requests and comments. We've been made aware
  that the current licensed establishment does not have a regular and
  consistent supply of takeaway alcohol and doesn't cater to the needs of
  the majority of the Gravesend community.

## **Staff Comment**

The proposed development will satisfy a confirmed need within the Gravesend community to provide a neighbourhood shop and café. The proposed development will be gratifying the communities need and the traveling publics need for local goods and services that are available 7 days a week.

In considering the social and economic impacts of the proposed development on the locality, the assessment concludes that the ability of the proposed development to have positive impacts is immense. The proposed development will provide an alternative to the local community who at present travelling to Bingara (47.7km), Warialda (29.4km) or Moree (54.5km) to shop for day-to-day items and take-away food. The proposed development will also provide a meeting-place for locals and a stop-over for travellers, helping to sustain and grow the economy of Gravesend.

On the other side of the spectrum the negative social and economic impacts, such as the possibility of increased noise pollution of the surrounding dwelling and loss of privacy, can be mitigated so that the impacts are minimised or kept to an acceptable level.

This is page number	54 of the minutes	of the Community	y Services and	d Planning (	Committee
held on Thursday 11	March 2021				

Chairman	
----------	--

# Attachment 1 Attachments

Change of Use of an Existing Building from a Dwelling to a Neighbourhood Shop/Café/Take Away Food and Drink Premises

No further social or economic benefits or deficiencies are considered apparent for the proposed development

### 4.13 Cumulative Impacts

### **Proponents Submission**

No Comment

#### Staff Comment

Gravesend has been in the past serviced by a similar type of development, located next door at 51 Railway Parade, however this business closed a few years ago. Some of the goods and services that were provided by the general store at 51 Railway Parade have been provided, with varying success, by the Gravesend Hotel.

Indications are that the local community is welcoming of the proposed developments intention to provide general store/café/take-way food and drink service. However, consideration needs to be given to the cross over services (take-away alcohol) intended to be provided by the proponent that are or are intended to be provided by other existing Gravesend businesses.

### 5. \$4.15 (1) (c) The suitability of the site for the development

#### **Proponents Submission**

No Comment

#### Staff Comment

The perceived impacts of the conversion of the existing building into a neighbourhood store/café/take away food and drink premise are limited to the neighbouring dwellings. These impacts, mainly noise and privacy impacts, can be adequately mitigated by the erection of appropriately sized fence along the eastern boundary and restricting the operating hours to preserve the neighbourhoods right to peace and quiet in the most sensitive hours of the day (eg prior to 7am and after 9pm).

The proposed development site has existing access to the main road, being Railway Parade/Gwydir Highway) and has access to existing street parking, thus it is not expected that traffic using the proposed development shall overpower the existing road infrastructure. No other significant impacts are expected and as such the site is therefore consider suitable for the development.

Any condition/s will be included in the draft schedule of conditions, as necessary.

#### S4.15 (1) (d) Any submission made in accordance with this Act or the Regulations.

As the development is not considered designated nor integrated development the proposed feedlot was notified in accordance with Council's Community Participation Plan. The proposed development was exhibited on the Gwydir Shire Council's website for a period of 14 days. In addition, two (2) adjoining property owners

This is page number 55 of the minutes of the Community Services and Planning Committee held on Thursday 11 March 2021

Chairman	
----------	--

# Attachment 1 Attachments

Change of Use of an Existing Building from a Dwelling to a Neighbourhood Shop/Café/Take Away Food and Drink Premises

received written notification of the proposed development, also with a submission period of 14 days. There were two submission received.

The proposed development was not internally or externally referred to any Council Departments or Government agencies for comment.

The following is a summary of the issues and concerns raised in the public submissions.

- Privacy/overlooking impacts on the neighbouring dwellings are a major concern, given the proposed opening hours and type of operation (BYO Alcohol and outdoor dining);
- Noise impacts on the neighbouring dwellings are a major concern, given the proposed opening hours and type of operation (BYO Alcohol and outdoor dining):
- Availability of take-away alcohol from 5.00am in the morning to 10.00pm at night – 7 days per week;
- 4. Overall hours of operation being 5.00am to 10.00pm, 7 days per week;
- The need for a licensed take-away bottle shop in a small community that already has a Hotel which is in close proximity to the proposed development;
- No indication of any appropriate privacy screening or boundary fencing/screening in the proposed development application that would help with expected privacy and noise issues that could be experienced by the two neighbouring dwellings.

### **Proponents Submission**

 Privacy/overlooking impacts on the neighbouring dwellings are a major concern, given the proposed opening hours and type of operation (BYO Alcohol and outdoor dining);

Construction of an 1800mm high corrugated iron fence on the eastern boundary will take place. This was not included in the initial DA as a DA is not required for this. Removal of existing fence can be done in consultation with neighbouring landowner.

Further to above recommendation, we could instead construct a 2100mm high corrugated fence to further negate any privacy & noise concerns, if Council would allow this to take place.

 Noise impacts on the neighbouring dwellings are a major concern, given the proposed opening hours and type of operation (BYO Alcohol and outdoor dining);

The BYO facility would not be operational until 10am daily, even though permission is sought to have our Trading Hours from 5am – 10pm.

This is page number 56 of the minutes of the Co	ommunity Services and Planning Committee
held on Thursday 11 March 2021	

# Attachment 1 Attachments

Change of Use of an Existing Building from a Dwelling to a Neighbourhood Shop/Café/Take Away Food and Drink Premises

The proposed hours are allowing us to trade during seasonal periods throughout the year ie Harvest, Planting & Daylight Savings.

Our hours of trade will fall between the difference regulated noise control times. Our understanding is that the noise control limits do not apply to persons sitting in an outdoor dining space.

 Availability of take-away alcohol from 5.00am in the morning to 10.00pm at night – 7 days per week;

Refer to point 2.

Take away alcohol will not be available prior to 10am daily as per licensing regulations. The sale of liquor will conclude as per the daily hours of operation. Eg. Mon – Thursday 10am –6pm or Friday 10am – 8am.

4. Overall hours of operation being 5.00am to 10.00pm, 7 days per week;

Our regular trading hours are not confirmed as yet and will be determined by our customer base, however, it is anticipated that they may be 7am to 6pm Monday to Friday with shortened hours on the weekend.

There will be occasions that our hours will extend past this times due to seasonal demands and private social gatherings. Ie. Harvest, Planting, Daylight Savings or Birthday Party.

We were advised by staff at Gwydir Shire Council to submit our maximum hours to cover seasonal variations ie Harvest, Planting, Occasional Social Gatherings. We have followed this advice as per hours noted on our DA.

 The need for a licenced take-away bottle shop in a small community that already has a Hotel which is in close proximity to the proposed development;

Our application for a licensed / BYO premises came about as a result of continued community requests and comments. We've been made aware that the current licensed establishment does not have a regular and consistent supply of take away alcohol and doesn't cater to the needs of the majority of the Gravesend community.

 No indication of any appropriate privacy screening or boundary fencing/screening in the proposed development application that would help with expected privacy and noise issues that could be experienced by the two neighbouring dwellings.

Please refer to point 1 above.

There's already a 1800mm high corrugated iron fence on the western boundary. There will be NO windows on the western side of the building.

### Staff Comment

The concerns raised in the public submission were centred around four main areas.

This is page number 57 of the minutes of the Community Services and Planning Committee held on Thursday 11 March 2021

Chairman	 	 
Chairman	 	 

## Attachment 1 Attachments

Change of Use of an Existing Building from a Dwelling to a Neighbourhood Shop/Café/Take Away Food and Drink Premises

- · Hours of operation
- · Privacy impacts
- · Noise impacts
- The sale of take-away alcohol

The first three points can be restricted or mitigated to satisfactorily minimise the impacts to the surrounding area by the inclusion of conditions in any approval issued. Should a fence with a height of 2100mm be needed along the eastern boundary than this needs to be considered as a part for this development's determination.

The last point shall be controlled/restricted/monitored by Liquor & Gaming NSW should a Packaged Liquor Licence be granted for the premises.

Any condition/s will be included in the draft schedule of conditions, as necessary.

## 7. S4.15 (1) (e) The public interest

Federal, State and Local Government Interests and Community Interests.

#### **Proponent Submission**

No Comment

#### Staff Comment

As the development is not considered designated and/or integrated development. The proposed development, being a neighbourhood store/café/take-away food & drink premise, was notified in accordance with Council's Community Participation Plan 2019

There were two public submissions received by Council which raised concerns mainly regarding privacy and noise issues, which can be satisfactorily mitigated by the erection of a suitable fence and the setting of reasonable and sustainable operating hours for the development.

Where appropriate, conditions have been included in the Draft Schedule of Conditions that require and regulate the proposed development.

The overall opinion of the assessor is that the proposed development is consistent with the existing land use, will satisfy a confirmed community need and will not substantially impact the locality (once mitigation measure have been complied with).

Thus, the proposed development (including the change of use of the existing building from a dwelling to a neighbourhood shop/café/take-away food & drink premises/BYO outdoor dining and all the necessary alterations and additions to facilitate the change in use) is considered to have a positive long term impact on the Gravesend community and will only cause manageable localised negative impact to the particularly the eastern adjoining residents.

Therefore, it is considered that the proposed development will be in the public interest.

This is page number 58 of the minutes of the Community Services and Planning Committee held on Thursday 11 March 2021

Chairman	 	 
Chairman	 	 

## SCHEDULE OF CONDITIONS

## **PART A - GENERAL**

1 This consent relates to drawings/details submitted to Council with Development Application Number 3/2021.

Submitted Item	Council's Stamp No/Date	Drawing/Job No	Drawn by	Dated
Site Plan, Existing Floor and Proposed Floor Plans, Elevations	3/2021 -	CKWARBY/20 20 – Sht's 4/4	Bdaa Building Designers	Dec 2020
Licensed and BYO Area Plan	3/2021 -	CKWARBY/20 20 – Sht's 1/1	Bdaa Building Designers	Dec 2020
Statement of Environmental Effects	3/2021 -	Sht's 10/10	C & K Warby	15/12/2020

**Note:** Any amendment to the development or to these conditions will require the consent of the Council.

- In order that the development of the land is undertaken in an orderly and coordinated manner, the development consent shall lapse five years after the determination date unless the development has been physically commenced as set out in s95 (4) and (5) of the Environmental Planning and Assessment Act, 1979.
- The development must be carried out in accordance with the Development Application and accompanying plans, drawings and other documents as amended by conditions of this consent.

**Note:** Any amendment to the development or to these conditions will require the consent of the Council.

## 4 Advisory Note 1

The applicant is advised that prior to construction of the approved development it is necessary to obtain a **Construction Certificate**. A Construction certificate may be issued either by a Council or an approved accredited certifier. A separate application, complete with detailed plans and specifications, must be made for a Construction certificate.

5 The attached deck attached is not to be further enclosed without prior Council approval.

This is page number 59 of the minutes of the Community Services and Planning Committee held on Thursday 11 March 2021

Attachment 1
Attachments

Change of Use of an Existing Building from a Dwelling to a Neighbourhood Shop/Café/Take Away Food and Drink Premises

## 6 Vegetation Management/Clearing - not requiring a development consent

Under the Biodiversity Conservation Act 2016, prior to undertaking any vegetation management/removal on rural lands which fall outside of the allowable activities or the Land Management Code of Practice as prescribed by the Local Land Services Act - a Biodiversity Assessment Report (prepared by an accredited assessor) may be required to be submitted to the Native Vegetation Panel for assessment.

For further information see attached LLS guideline "Allowable Activities for Landholders" and/or visit <a href="www.lls.nsw.gov.au">www.lls.nsw.gov.au</a> and /or contact LLS – North West Region on 02 6790 7600 (Narrabri) or 02 6750 9000 (Moree).

Reason: To secure sustainable vegetation management whilst preserving the native ecological systems, habitat, flora and fauna for the region.

The applicants/property owner should note that the Commonwealth Disability Discrimination Act 1992 provides opportunity for public complaint potentially leading to legal action if access to premises by people with disabilities or their carers is precluded. This may require action to provide or improve access in addition to the minimum requirements of the Building Code of Australia, particularly if such work would not cause "unjustifiable hardship" for the proprietors or owners, an issue which Council may be unable to assess in detail. The Human Rights and Equal Opportunity Commission has released Advisory Notes on access to Premises which are available for Council on request. The Commission can also provide further information on this issue (Telephone No. 02 9284 9761).

In addition to Human Rights considerations, as a substantial proportion of the community suffer from mobility handicaps, provision of good access to premises is also good business practice.

- 8 a) All work must be carried out in accordance with AS4674-2004 Design, Construction and fit-out of food premises.
  - b) The food business must provide Council with a copy of their notification or licensing by the NSW Food Authority as required by the Food Regulation 2004 before an occupation certificate (whether interim or final) is issued.
  - c) The food business must comply with the requirements of the Food Act 2003 and the Food Regulations 2004.
  - The food business must comply with the requirements of the Food Safety Standards Code.

This is page number 60 of the minutes of the Community Services and Planning Committee held on Thursday 11 March 2021

## 9 Change of Building Use

Any change of use/classification in relation to the use of the building or site shall not be made until approval in writing by this Council is first obtained.

#### 10 Disposal of excavated material

Any excavated material not used on the site as fill is to be disposed of in accordance with the requirements of the Protection of the Environment Act 1997 and its regulations

## 11 Compliance

- The Applicant must put in place a management system, and take reasonable steps, to ensure that employees, contractors and sub-contractors are aware of, and comply with, the conditions of this consent relevant to their respective activities.
- b. The Applicant must be responsible for the works the subject of this consent and the environmental impacts that may result from those works, and must put in place an environmental management system governing the conduct of all persons on the site, including contractors, subcontractors and visitors.

## 12 Heritage and Archaeology

### Impact of Works - Aboriginal Relics

If any Aboriginal archaeological relics are found or uncovered during the course of the work, then all works shall cease immediately in that area and the applicant shall contact the Department of Environment Climate Change and Water and Council. Depending on the possible significance of the relics, an archaeological assessment and an excavation permit under the *National Parks & Wildlife Act 1974* may be required before further works can be considered in that area. The applicant shall comply with any request made by the Department of Environment Climate Change and Water and/or Council to cease work for the purposes of archaeological recording.

## 13 Advisory Note 2

A Packaged Liquor License shall be obtained from Liquor & Gaming NSW, prior to the sale or supply of any take-away liquor from the premises.

## PART A - PLANNING

1 All proposed building, site works or property improvement indicated on the

This is page number 61 of the minutes of the Community Services and Planning Committee held on Thursday 11 March 2021

Chairman	 	 	 	 	 	
Onamian	 	 	 	 	 	

submitted plans or otherwise required under the terms of this consent being completed prior to occupation of the premises.

**Reason:** To ensure compliance with the provisions of the Environmental Planning and Assessment Act, 1979.

#### 2 Access from Old Church Lane

A piped culvert shall be installed to provide all weather access from Old Church Lane into the rear of 49 Railway Parade, Gravesend. The access shall be designed and constructed in accordance with Council's guidelines and standards.

3 All internal driveways, parking areas, loading bays and vehicular turning areas being constructed with a base course of adequate depth to suit design traffic, being sealed with either bitumen seal, asphalted concrete, concrete, interlocking pavers or other suitably compacted and durable material and being properly maintained; full details to be indicated on plans submitted with the Construction Certificate.

**Reason:** To facilitate the use of vehicular access and parking facilities and to minimise any associated noise and dust nuisance.

4 a. The vehicular entrance and exit driveways and the direction of traffic movement within the site being clearly indicated by means of suitable signs and pavement markings.

**Reason:** To ensure the orderly and efficient use of on-site parking and driveway access in the interest of traffic safety and convenience.

 All vehicular movement to and from the site being in a forward direction.

Reason: To ensure that the proposed development does not give rise to vehicle reversing movements on or off the Public Road with consequent traffic accident potential and reduction in road efficiency.

5 a. Any vehicles or plant owned or operated by the occupants of the premises in connection with the conduct of their business are to be parked within the confines of the site in spaces designated on the submitted plans or as otherwise provided in accordance with the conditions of this consent.

**Reason:** To ensure that the proposed development does not give rise to the parking of commercial vehicles within the adjacent public road, with consequent reduction in road efficiency and increased accident potential.

This is page number 62 of the minutes of the Community Services and Planning Committee held on Thursday 11 March 2021

c. Proposed parking areas, service bays, truck docks, driveways, vehicular ramps and turning areas are to be maintained clear of obstruction and used exclusively for purposes of car parking, loading and unloading, and vehicle access respectively. Under no circumstances are such areas to be used for the storage of goods or waste materials.

**Reason:** To ensure that the proposed/required parking, loading/unloading facilities and associated driveways function efficiently for their intended purpose.

6 On-site car parking accommodation is to be provided for minimum of two staff vehicles.

**Reason:** To ensure the provision of adequate on-site parking facilities for the business operators and employees and to ensure that adequate street parking remains available for patrons and other road users.

7 All adjustments to existing utility services made necessary by the development are to be undertaken by the developer at no cost to Council.

**Reason:** To protect the community against costs/expenses resulting from a development.

The implementation of this development shall not adversely affect the amenity of the neighbourhood by reason of the emission or discharge of noise, vibration, fumes, vapour, steam, soot, ash, dust, waste water, waste products, grit, oil or other harmful products during both construction and the subsequent operation of the development.

Reason: To protect the amenity of the area.

## 9 Erection of a Boundary Fence between 49 and 51 Railway Parade

- a. The proponent shall erect a solid fence (eg. Colourbound) to a minimum height of 2100mm from ground level (existing) along the shared boundary line between 49 and 51 Railway Parade. Where the fence is located on a slope the fence must not be more than 2400mm above ground level (existing) at each step. All footing and structural details regarding the fence shall be supplied to Council and assessed as part of the Construction Certificate.
- b. The 2100mm high fence shall run from the northern boundary line (boundary with Railway Parade) for at least 25 metres along the eastern boundary line and finish at a point level with the rear of the detached dwelling located on 51 Railway Parade.
- c. The proponent may, if they wish, to continue the solid fence for the

This is page number 63 of the minutes of th	e Community Services	and Planning Committee
held on Thursday 11 March 2021		

remainder of the boundary line but only to a height of 1800mm above ground level (existing), but must not be more than 2200mm above ground level (existing) at each step.

- d. Any vegetation overhanging the existing fence line shall be trimmed to allow the construction of the new fence.
- The demolition of the existing fence and the erection of the new fence shall be undertaken in accordance with the Dividing Fencing Act 1991.

Note: To mitigate, as much as possible, any privacy and/or noise impacts to the neighbouring residential building emanating from the BYO Outdoor Dining area and/or overlooking from the kitchen within 49 Railway Parade, Gravesend.

## PART A - HEALTH

The food preparation and storage areas (including washrooms, bars, servery and garbage areas), fixtures, fittings and appliances shall be constructed, installed and maintained in accordance with the AS 4674-2004, Food Act 2003, Food Regulation 2015 and Food Safety Standards Code.

## 2 Operating hours

- Monday to Thursday 6.00 am to 9.00 pm
- Friday and Saturday 6 am to 10 pm
- Public Holidays 6.00 am to 9.00 pm

Reason: To protect the amenity of the area as much as possible.

3 All covered outdoor areas that permit smoking must comply with the Smoke Free Environment Act, 2000 and the Smoke Free Environment Amendment (Enclosed Places) Regulation, 2006.

## **PART A - BUILDING**

1 Water saving and reuse measures

The applicant shall, as far as practicable, implement water saving and reuse measures onsite to reduce water consumption and promote energy efficiency.

## 2 Structural Adequacy

The Applicant shall ensure that all new buildings, structures, and transportable buildings/structures are constructed in accordance with the

This is page number 64 of the minutes of the Community Services and Planning Committee held on Thursday 11 March 2021

relevant requirements of the BCA.

#### Notes:

- Under Part 4A of the EP&A Act, the Applicant/Owner is required to obtain construction and occupation certificates for the proposed building works.
- Part 8 of the EP&A Regulation sets out the detailed requirements for the certification of development.

## PART B - PRIOR TO COMMENCEMENT OF BUILDING WORK

## 1 Advisory Note 3

These matters must be addressed (included in the Plans and Specifications) before the issue of a Construction Certificate.

Compliance with Building Code of Australia:

All aspects of the building design shall comply with the applicable performance requirements of the *Building Code of Australia* so as to achieve and maintain acceptable standards of structural sufficiency, safety (including fire safety), health and amenity for the ongoing benefit of the community. Compliance with the performance requirements can only be achieved by:-

- a. complying with the deemed to satisfy provisions, or
- b. formulating an alternative solution which:
  - i. complies with the performance requirements, or
  - ii. is shown to be at least equivalent to the deemed to satisfy provision, or
- c. A combination of (a) and (b)

## 2 Notification of Commencement of Work

At least two (2) days prior to work commencing on site, Council must be informed, by the submission of Form 7 of the *Environmental Planning & Assessment Regulation, 1998*, of the name and details of the Principal Certifying Authority and the date construction work is proposed to commence

## 3 Advisory Note 4

## **Toilet Facilities:**

 Toilet facilities are to be provided, at or in the vicinity of the work site on which work involved in the erection or demolition of a building is being carried out, at the rate of one toilet for every 20

This is page number 65 of the minutes of the Community Services and Planning Committee held on Thursday 11 March 2021

Chairman	
----------	--

persons or part of 20 persons employed at the site.

- 2. Each toilet provided:
  - a. must be a standard flushing toilet, and
  - b. must be connected:
    - i. to a public sewer, or
    - ii. if connection to a public sewer is not practicable, to an accredited sewage management facility approved by the Council, or
    - iii. if connection to a public sewer or an accredited sewage management facility is not practicable, to some other sewage management facility approved by the Council.
- The provision of toilet facilities in accordance with this clause must be completed before any other work is commenced.
- 4. In this clause:

accredited sewage management facility means a sewage management facility to which Division 4A of Part 3 of the Local Government Act (Approvals) Regulation 1993 applies, being a sewage management facility that is installed or constructed to a design or plan the subject of a certificate of accreditation referred to in clause 95B of the Regulation.

approved by the Council means the subject of an approval in force under Division 1 of Part 3 of the *Local Government* (Approvals) Regulation 1993.

**public sewer** has the same meaning as it has in the *Local Government (Approvals) Regulation 1993.* 

sewage management facility has the same meaning as it has in the Local Government (Approvals) Regulation 1993.

## 4 Advisory Note 5

- 1. Signs to be Erected on Building and Demolition Sites:
  - A sign must be erected in a prominent position on any work site on which work involved in the erection or demolition of a building is being carried out:-
    - stating that unauthorised entry to the work site is prohibited, and

This is page number	66 of the minutes of t	he Community	Services ar	nd Planning (	Committee
held on Thursday 11	March 2021				

- showing the name of the person in charge of the work site and a telephone number at which that person may be contacted outside working hours.
- Any such sign is to be removed when the work has been completed.
- c. This clause does not apply to:-
  - building work carried out inside an existing building, or
  - building work carried out on premises that are to be occupied continuously (both during and outside working hours) while the work is being carried out.

## 2. Signs to be erected on development sites

The principal certifying authority and the principal contractor for any building work, subdivision work or demolition work authorised to be carried out on a site by a development consent or complying development certificate must ensure that they each provide a rigid and durable sign showing the person's identifying particulars so that they can be read easily by anyone in any public road or other public place adjacent to the site:

- is erected in a prominent position on the site before the commencement of the work, and
- is maintained on the site at all times while this clause applies until the work has been carried out.
- 3. In this clause, the "identifying particulars" for a person means:
  - the name, address and telephone number of the person, and
  - ii) in the case of a principal contractor, a telephone number on which the principal contractor may be contacted at any time for business purposes.
- Nothing in this clause requires the erection of more than one sign on a site or prevents the use of an appropriate sign that has already been erected on a site.

## 5 Site Management

Run-off and erosion controls must be implemented before construction to prevent soil erosion, water pollution or the discharge of loose sediment on surrounding land, as follows:

a) divert uncontaminated run-off around cleared or disturbed areas.

This is page number 67 of the minutes of the Community Services and Planning Committee held on Thursday 11 March 2021

Chairman					

# Attachment 1 Attachments

Change of Use of an Existing Building from a Dwelling to a Neighbourhood Shop/Café/Take Away Food and Drink Premises

- erect a silt fence to prevent debris escaping into drainage systems or waterways.
- c) prevent tracking of sediment by vehicles onto roads,
- stockpile topsoil, excavated material, construction, landscaping supplies and debris within the site.

## 6 Advisory Note 6

## Dial before you Dig

Underground assets may exist in the area that is subject to this application. In the interests of health and safety and in order to protect damage to third party assets please contact Dial before you Dig at <a href="https://www.1100.com.au">www.1100.com.au</a> or telephone on 1100 before excavating or erecting structures (This is the law in NSW).

If alterations are required to the configuration, size, form or design of the development upon contacting the Dial before you Dig service, an amendment to the development consent (or a new development application) may be necessary. Individuals owe asset owners a duty of care that must be observed when working in the vicinity of plant or assets.

It is the individual's responsibility to anticipate and request the nominal location of plant or assets on the relevant property via contacting the Dial before you Dig service in advance of any construction or planning activities.

## 7 Advisory Note 7

## Telecommunications Act 1997 (Commonwealth)

Telstra (and its authorised contractors) are the only companies that are permitted to conduct works on Telstra's network and assets. Any person interfering with a facility or installation owned by Telstra is committing an offence under the Criminal Code Act 1995 (Cth) and is liable for prosecution. Furthermore, damage to Telstra's infrastructure may result in interruption to the provision of essential services and significant costs.

If you are aware of any works or proposed works which may affect or impact on Telstra's assets in any way, you are required to contact: Telstra's Network Integrity Team on Phone Number 1800810443.

## 8 Advisory Note 8

## Disturbance or Impact on Telecommunications Infrastructure

 If the development is likely to disturb or impact upon telecommunications infrastructure, written confirmation from the

This is page number 68 of the minutes of the Community Services and Planning Committee held on Thursday 11 March 2021

Chairman	 	 
Chairman	 	 

service provider that they have agreed to the proposed works must be submitted to the Principal Certifying Authority prior to the issue of a Construction Certificate or any works commencing.

The arrangements and costs associated with any adjustment to telecommunications infrastructure shall be borne in full by the applicant/developer.

## PART C - DURING BUILDING WORK

## 1 Compliance with the Building Code of Australia

All building work must be carried out in accordance with the provisions of the *Building Code of Australia*.

## 2 Advisory Note 9

- (a) Except as specified in (b) below, the critical stage inspections may be carried out by the Principal Certifying Authority (PCA) or, if the PCA agrees, by another Certifying Authority.
- (b) The last critical stage inspection required to be carried out must be carried out by the Principal Certifying Authority.

The applicant is advised that the critical stage inspections as listed are mandatory. Council, if chosen as the Principal Certifying Authority (PCA) will require the listed inspections.

A Compliance Certificate or other form of documentary evidence shall be issued/provided for the following applicable stages of the building construction in order that the work may immediately progress:

## **Mandatory Inspections**

Stage		Work
a.	Prior to Construction Certificate	Prior to the issue of a Construction Certificate
b.	Footing System	After excavation for, and prior to the placement of any footings.
C.	Reinforced Concrete	Prior to pouring any in-situ reinforced concrete building element.
d.	Frame work	Prior to covering of the framework for any floor, wall, roof or other building element
e.	Stormwater Drainage	Prior to covering any stormwater drainage connections.

This is page number 69 of the minutes of the Community Services and Planning Committee held on Thursday 11 March 2021

f.	Completion	After the building work has been completed and prior to any Occupation Certificate being issued in relation to the building.
Note:	shall certify that all rel	tificate issued for the above stages of construction evant ancillary or dependent work has been ance with the Building Code of Australia and any consent.

## 3 Noise Impact Control

- Any noise generated during the implementation/construction of the development shall not exceed the limits specified in the Protection of the Environment Operations Act 1997.
- b. The hours of work for any noise generating activities associated with the construction of the proposed development are limited to between 7.00 am and 6.00 pm, Mondays to Friday inclusive, and between 8:00 am and 1:00 pm on Saturdays. No works may be carried out on Sundays or on Public Holidays, or otherwise outside the stated hours except where:
  - noise from the construction activity is inaudible at the nearest affected residential receiver; or
  - b. it is necessary for the delivery of materials as requested by Police or other authorities for safety reasons; or
  - where it is necessary emergency work to avoid the loss of lives, property and/or to prevent environmental harm.
- c. The premises being used and operated without excessive noise (namely noise sufficient to provoke justifiable public complaint, having regard to the provisions of the *Protection of the Environment Operations Act, 1997* or other nuisance/pollution, to maintain the amenity of the locality. Noise levels must be restricted to a maximum of 5dBA above the background noise levels at any time, measured at the boundaries of the site.

## 4 Building Materials and Wastes

Building and construction materials, plant, equipment and the like are not be placed or stored at any time on Council's footpath or roadway.

## 5 Surface Drainage

All roof and surface waters shall be piped to the street table drain by means of approved piping.

NOTE: This still allows the use of a water storage tank with the system.

### 6 Hot Water Delivery Systems

This is page number 70 of the minutes of the Community Services and Planning Committee held on Thursday 11 March 2021

- a. Tempering valves shall be fitted on all hot water plumbing systems to restrict the delivery temperature of hot water to sanitary appliances to not more than 50° Celsius. The device shall be located to permit access for servicing and repairs.
- Cold water expansion devices with overflow discharges piped one metre clear of the hot water heating device shall be installed on the cold water inlet of all hot water heating devices.

### 7 Excavations and Backfilling

- All excavations and backfilling associated with the erection or demolition of a building must be executed safely and in accordance with appropriate professional standards.
- All excavations associated with the erection or demolition of a building must be properly guarded and protected to prevent them from being dangerous to life or property.
- 8 All existing asbestos cement roofing, cladding and lining material shall be removed prior to the building being demolished/relocated. All asbestos cement material shall be removed, handled and disposed of strictly in accordance with the National Occupational Health and Safety Commissions Code of Practice for the Safe Removal of Asbestos and WorkCover requirements.

**Reason:** To protect the amenity of the area and comply with the requirements of WorkCover.

## 9 Demolition

Any demolition works forming part of this approval or required to allow work to be carried out are to be in accordance with AS2601 1991- The demolition of structures. Disposal of Waste material shall be to a Council landfill facility and any disposal fees paid as required under Council's current Fees and Charges.

**Reason:** To protect the amenity of the area and limit the impact on the environment.

## 10 External Finish of Building

Design and colour of the building is to aesthetically blend into the surrounding environment and shall have a low reflectivity.

## 12 Visual Amenity

This is page number 71 of the minutes of the Community Services and Planning Committee held on Thursday 11 March 2021

The Applicant/Owner shall carry out the development in a way that prevents and/or minimises the visual impacts of the development.

### 13 Lighting Emissions

- 1 The Applicant/Owner shall take all practicable measures to prevent and/or minimise any off-site lighting impacts including light spill and prevent contribution to sky glow from the development.
- 2 All external lighting associated with the development shall comply with Australian Standard AS4282(INR) 1995 – Control of Obtrusive Effects of Outdoor Lighting.

## PART D - PRIOR TO ISSUE OF OCCUPATION CERTIFICATE

## 1 Compliance with Conditions

The use or occupation of the approved development shall not commence until such time as all conditions of this development consent have been complied with. The use or occupation of the development prior to the compliance with all conditions of development consent may make the applicant/developer liable to legal proceedings.

## 2 Road Damage

The cost of repairing any damage caused to Council's assets in the vicinity of the subject site as a result of construction works associated with the approved development is to be met in full by the applicant/developer prior to the issue of an Occupation Certificate.

## 3 Removal of Temporary Facilities

- All temporary builder's signs or other site information signs are to be removed upon the completion of site works.
- Any hoarding or similar barrier erected to protect a public place is to be removed from the site prior to the use or occupation of the development.
- Any temporary toilet facilities provided during construction works are to be appropriately dismantled, disconnected and removed from the site.
- d. All temporary soil erosion controls employed during construction are to be removed and other permanent measures are to be implemented prior to the use or occupation of the development.

This is page number 72 of the minutes of the Community Services and Planning Committee held on Thursday 11 March 2021

Chairman	
----------	--

## 4 Fencing - Units

Provision and maintenance thereafter of permanent and effective acoustic and screen fencing. Final locations materials and dimension need to be provided to Council prior to the issue of a Construction Certificate and must be completed prior to issue of an Occupation Certificate.

### 5 Fire Safety Certificate - Interim Certificate

An interim fire safety certificate or final fire safety certificate is to be furnished (by the owner of the building) to the satisfaction of the Principal Certifying Authority (PCA) prior to the issue of any Interim Occupation Certificate.

### <u>Advice</u>

A person who carries out the assessment for either the Interim or Final Certificate must inspect and verify the performance of each specified fire safety measure and must test the operation of each new item of equipment installed in accordance with the Schedule.

#### 6 Fire Safety Certificate - Final Certificate

The essential fire safety measures referred to in the Fire Safety Schedule issued with the Construction Certificate, excluding any existing measures, are to be installed within the building.

A Final Fire Safety Certificate is to be furnished by the owner of the building to the Principal Certifying Authority (PCA) prior to the issue of the Final Occupation Certificate, in respect of all essential fire safety measures specified in the Fire Safety Schedule issued with the Construction Certificate.

The Certificate should state that each specified essential fire safety measure has been assessed by a properly qualified person (chosen by the owner), and was found to be capable of performing to a standard not less than that specified in the Schedule.

#### Advice

A person who carries out the assessment for either the Interim or Final Certificate must inspect and verify the performance of each specified fire safety measure and must test the operation of each new item of equipment installed in accordance with the Schedule

# PART E - POST OCCUPATION

## 1 Annual Fire Safety Certificate

This is page number 73 of the minutes of the Community Services and Planning Committee held on Thursday 11 March 2021

Chairman	
----------	--

The owner of the building must certify to Council every year that the essential fire safety measures installed in the building have been inspected and are capable of operating to the required minimum standard.

The certificate shall be on, or to the effect of, Council's Fire Safety Statement.

## PART F - OTHER APPROVALS

1 No other approvals were issued as a part of this consent.

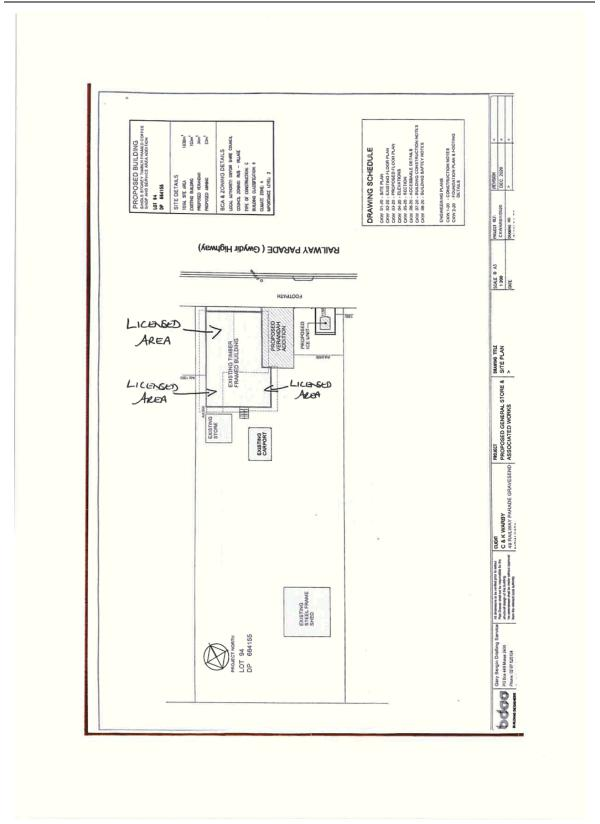
#### **REASONS FOR CONDITIONS:**

The above conditions have been imposed:-

- to ensure compliance with the terms of the Environmental Planning Instrument and/or Development Control Plan;
- (b) having regard to Council's duties of consideration under Section 79C(1) of the Environmental Planning and Assessment Act, 1979 (as amended) as well as Section 80A of the Act which authorises the imposing of consent conditions;
- (c) to protect the existing and likely future amenity of the locality;
- (d) prevent, minimise, and/or offset adverse environmental impacts;
- set standards and performance measures for acceptable environmental performance;
- provide for the on-going environmental management of the development;
- (g) to ensure compliance with the requirements of the Contaminated Land Management Act 1997 and any associated regulations, State Environmental Planning Policy, standards and guidelines;
- (h) having regard to the circumstances of the case and the public interest; and
- (i) to ensure compliance with the *Building Code of Australia* and referenced standards.

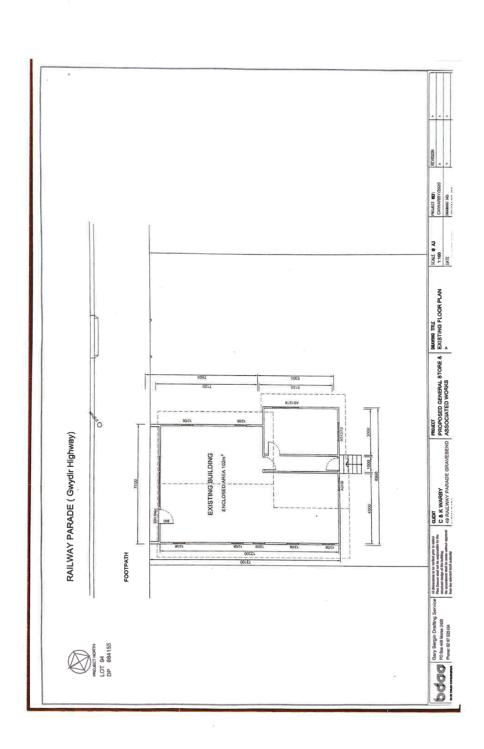
This is page number 74 of the minutes of the Community Services and Planning Committee held on Thursday 11 March 2021

Chairman	 	 
Chairman	 	 

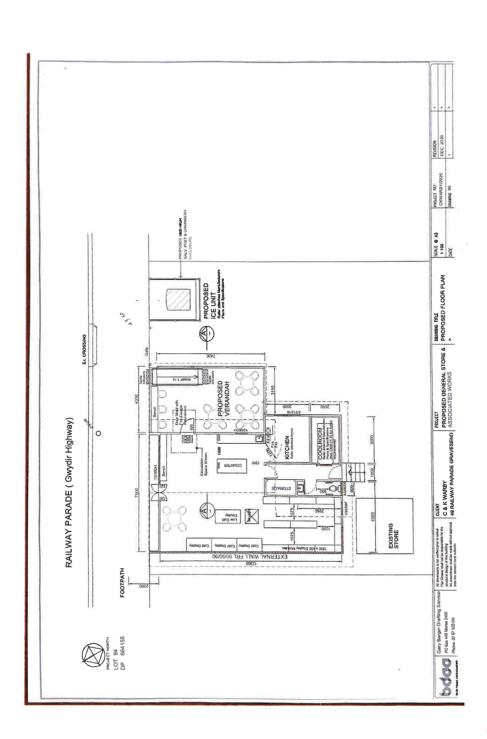


This is page number 75 of the minutes of the Community Services and Planning Committee held on Thursday 11 March 2021

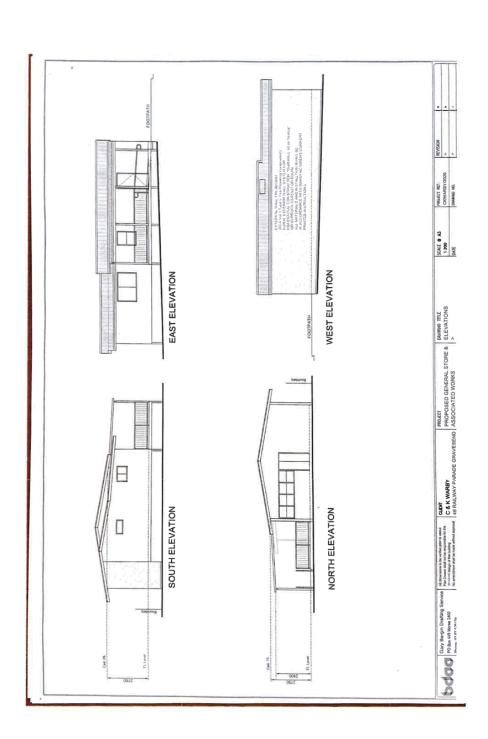
Chairman ......



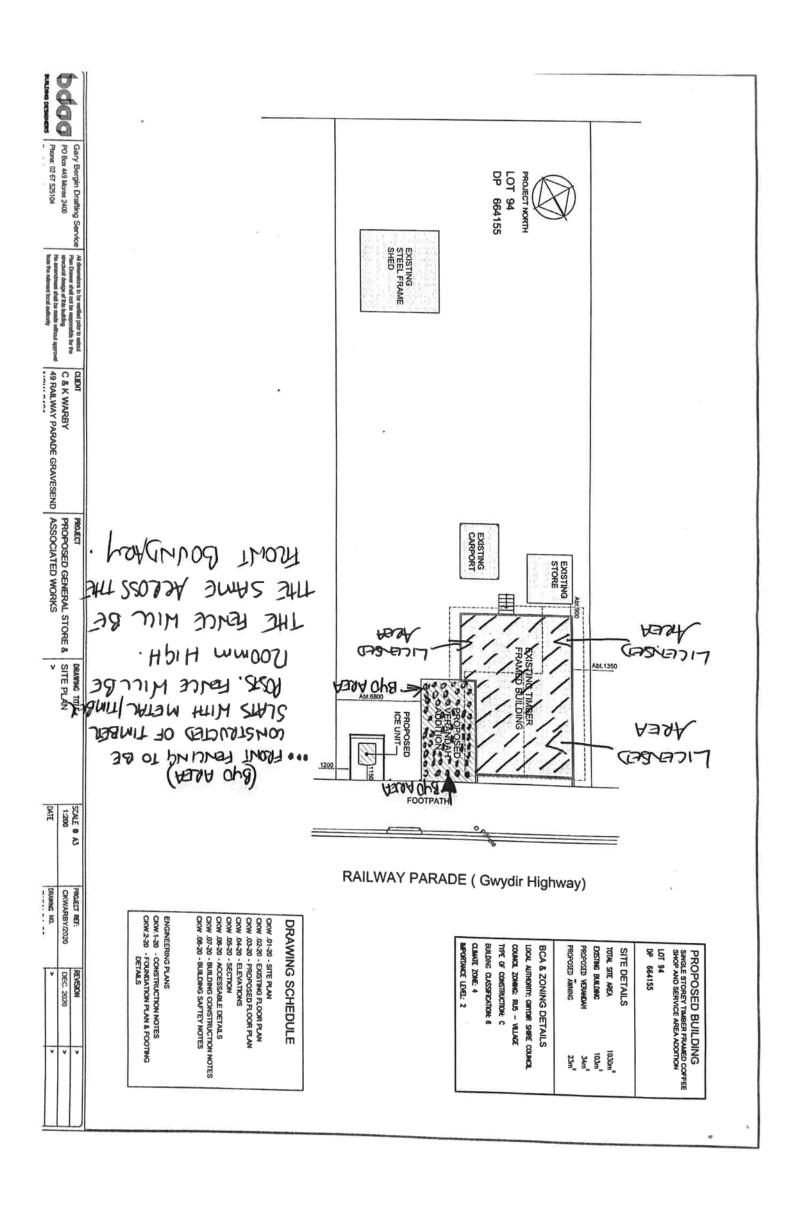
This is page number 76 of the minutes of the Community Services and Planning Committee held on Thursday 11 March 2021



This is page number 77 of the minutes of the Community Services and Planning Committee held on Thursday 11 March 2021



This is page number 78 of the minutes of the Community Services and Planning Committee held on Thursday 11 March 2021



### STATEMENT OF ENVIRONMENTAL EFFECTS

LEGISLATION – In accordance with Schedule 1 of the Environmental Planning and Assessment Regulations 2000 a development application must be accompanied by a Statement of Environmental Effects (except for designated development which is accompanied by an Environmental Impact Statement).

QUALIFIER – This Statement of Environmental Effects Template has been produced to assist applicants identify the environmental impacts of a development and the steps to be taken to protect the environment or lessen the expected harm.

The template is suitable for minor impact development such as dwellings, alteration & additions, outbuildings, small scale commercial & industrial development and minor subdivisions. It may be necessary for Council to request additional information depending on the nature and impacts of a proposal and the completeness of the document. This may result in the delay of the process of your application by Council.

Larger scale developments should be accompanied by a detailed and specific Statement of Environmental Effects. For further information in this regard please seek specific advice from Council's Environment Services Department.

### **APPLICATION DETAILS**

Applicants Name: CRAIG & KATE WARBY
Location of Development: Lot: 94 DP 664155
No. 49 Street: RAIL WAY PDE
Locality: GRAVESEND

### DESCRIPTION OF THE DEVELOPMENT

(Should include where applicable physical description of building, proposed building materials, nominated colour scheme, nature of use, details of any demolition etc).

PREMISE THEN TURNED INTO RESIDENTIAL PREMISE.

RETURNING TO INITIAL CLASSIFICATION & OPERATING AS A GENERAL STORE.

COLOUR SCHEME - GREY & WHITE.

REMOVAL OF NON-STRUCTURAL INTERNAL NATURE.

NATURAL BUILDING MATERIALS! INSULARD ROCFING, TIM BETU FRAMING, PLASTERBOARD SHEETING, GALVANISCO STEEL, HARDNOOD DELVING,

This is page number 80 of the minutes of the Community Services and Planning Committee held on Thursday 11 March 2021

Chairman	
----------	--

# **DESCRIPTION OF THE SITE**

(Describe the physical features such as shape, slope, vegetation, any waterways. Also describe the previous and current use/s on the site).

PREVIOUSLY NATIONAL AUST BANK THEN

A RESIDENTIAL PROPERTY.

RE-ESTALISHING A GENERAL STORE

IN GRAVESOND COMMUNITY.
SELLING GROCERY MINES, TAKETHAY FOOD,
TAKEALLAY ALLOHOL, GIFTS & NAMES.
Describe the use of the land adjoining the site?

EASTERN SIDE-FORMALLY GRAVESEND GENERAL STORE WITH RESIDENCE AT REAR.

WESTERN SIDE - RESIDENTIAL PROMISE.

## CONTEXT AND SETTING

Will the development:

Be visually prominent in the surrounding area? Why/Why not?

No □ Yes 🗷

LOCATED ON MAIN THOROUGHFARE THROUGH VILLAGE

Be inconsistent with the existing streetscape or Council's setback policies?

No □ Yes MAN

EYISTING BUILDING & CONSISTENT WITH NEIGHBOURING BUILDINGS.

This is page number 81 of the minutes of the Community Services and Planning Committee held on Thursday 11 March 2021

Attachment 1
Attachments

Change of Use of an Existing Building from a Dwelling to a Neighbourhood Shop/Café/Take Away Food and Drink Premises

> Be out of character with the surrounding area? Why/Why not?

No X Yes □

Impacts on the existing and likely future amenity of the area?
 Why/Why not?

No X Yes □

#### **ACCESS/TRAFFIC & UTILITIES**

(Note 1 dwelling = approx. 10 vehicle movements per day)

Is legal and practical access available to the development?

Describe where access is available:

No □ Yes 🕱

ACCESS AVAINABLE FROM FRONT OF PROPERTY (BIRECTLY FROM FOOTPATH).

Will development increase local traffic movements/volumes?
 If Yes, by how much?

No □ Yes 🕱

Why/Why not?

LOCAL TRAFFIC MOVEMENTS WILL INCREASE, MAIN INCREASE WINN BE LOCANS,

AS ON MAIN HIGHWAY-ALREADY BUSY.

Are additional access points to road network required?

No Fresh

Describe where additional access points are required from:

REQUESTING CULVERT TO ALLOW FOR REAR LAINE ACCESS.

This is page number 82 of the minutes of the Community Services and Planning Committee held on Thursday 11 March 2021

Attachment 1
Attachments

Change of Use of an Existing Building from a Dwelling to a Neighbourhood Shop/Café/Take Away Food and Drink Premises

Has vehicle manoeuvring and onsite parking been addressed in the design (commercial/Industrial/Mutti ResiPublic Buildings only)?
 No □ Yes □ Describe route of vehicle movements & number/type/location of parking:

NIA NO ONSITE TRAFFIC

 Is power, water, electricity, sewer and telecommunications services readily available to the site?
 Why/Why not?

No □ Yes 🗷

What type of vehicle/equipment will be used onsite?
 List number, use & type of vehicle/equipment:

STAFF VEHICLES - UP TO 3

Can/Is disabled access provided ?

Are disabled facilities to be installed/provided?

No ☐ Yes 🛣

Number & location:

RAMP PROVIDED FOR THOSE REQUIRING A MOBILITY AND OR HAVE AN IMPAIRMENT.

Method/timing/frequency/type of deliveries (loading and unloading)?

SEVERAL TIMES A WEEK.

DELIVERY OF GROCERY LINES

& STOCK

This is page number 83 of the minutes of the Community Services and Planning Committee held on Thursday 11 March 2021

Chairman ......

ENVIRONMENTAL IMPACTS		
Is the development likely to result in any form of air pollution (smoke, dust, odour etc)?  Why/Why not?	No <b>)</b> € Yes □	
Does the development have the potential to result in any form of water pollution (eg. Sediment run-off)?	No Ma Yes □	
Why/Why not?	🗶 =	
Will the development have any noise impacts above		
background noise levels (eg. Swimming pool pumps)?  Why/Why not?	No <b>Yo</b> Yes □	
	' . L	
<ul> <li>Does the development twolve any significant excavation or filling?</li> <li>Describe Location &amp; Quantity.</li> <li>Why/Why not?</li> </ul>	No XX Yes □	
Could the development cause erosion or sediment run-off (Including during the construction period)?  Why/Why not?	No <b>⊠</b> (Yes □	

This is page number 84 of the minutes of the Community Services and Planning Committee held on Thursday 11 March 2021

Attachment 1
Attachments

Change of Use of an Existing Building from a Dwelling to a Neighbourhood Shop/Café/Take Away Food and Drink Premises

<ul> <li>Is there any likelihood in the development resulting in soil contamination?</li> <li>Why/Why not?</li> </ul>	No ∭EL Yes □
<ul> <li>Is the development considered to be environmentally Sustainable (including provision of BASIX certificate where required)?</li> <li>Why/Why not?</li> </ul>	No □ Yes 🗷
<ul> <li>Is the development likely to disturb any aboriginal artefacts or relics?</li> <li>Why/Why not?</li> </ul>	No Mo Yes □
<ul> <li>Are there any threatened species, populations &amp;/or ecological communities &amp;/or their habitats on the land or nearby?</li> <li>If "Yes", How will the development impact? If "No", why not?</li> </ul>	No ፟፟፟፟፟ X Yes □
. Will there be external lighting? Describe location/type/wattage:  SPOTLIGHT AT REAR WITH.  DOWNLIGHTS ON DECK  LOW WATTAGE LIGHTS (	ROOF (CEILING)
BUILDING	

This is page number 85 of the minutes of the Community Services and Planning Committee held on Thursday 11 March 2021

Attachment 1
Attachments

Change of Use of an Existing Building from a Dwelling to a Neighbourhood Shop/Café/Take Away Food and Drink Premises

FLORA AND FAUNA IMPACTS
(For further information on threatened species, see <a href="https://www.threatenedspecies.environment.nsw.gov.au">www.threatenedspecies.environment.nsw.gov.au</a> )  - Will the development result in the removal of any native Vegetation from the site?  No
Is the development likely to have any impact on threatened     Species or endangered ecological communities?  (If the answer is yes to either of the over questions it may be necessary to have a format serven-part test completed to assess the impact on threatened species – applicants are encouraged to consult Council).  Describe location/quantity/type:
NATURAL & TECHNOLOGICAL HAZARDS
Is the development site subject to any of the following natural hazards:  Bushfire Prone? Landslip? Flooding? (Note if the site is identified as Bushfire Prone it will be necessary to address the Planning for Bushfire Protection Gutdelines and in the cast of subdivision the development will be Integrated. For further Information please consult the NSW Rural Fire Service web site www.rfs.new.gov.au).  Describe location/type/severity:
Will the development result in any technological hazards?  No Ⅸ Yes □  Describe hazard/s.  Why/Why not?

This is page number 86 of the minutes of the Community Services and Planning Committee held on Thursday 11 March 2021

Chairman ......

Attachment 1 **Attachments** 

Change of Use of an Existing Building from a Dwelling to a Neighbourhood Shop/Café/Take Away Food and Drink **Premises** 

> Identify any proposed hazardous materials &/or processes &/or any potential emissions from the proposal.

Describe:

## WASTE DISPOSAL

How will effluent be disposed of?

To Sewer 
Onsite

Indicate location/size/disposal method for onsite system:

SEPTIC TANK- EMPTIED ON ANNUAL BAGIS OR AS REQUIRED.

Will liquid trade waste be discharged to Council's sewer? Type and quantity?

No X Yes 🗆

How will stormwater (from roof and hard standing) be disposed of:

Street Drainage System

Street Drainage System

Describe:

FROM DOWNPIPE TO RISER IN YARD & SPREAD ONTO YARD.

Garbage & other Waste:

Will the development produce waste?

No ☐ Yes 🗶

If "Yes", please specify quantity:

What type/s of waste will be generated?

GENERAL FOOD WARTE, FOOD PACKAGING

+ BOXES

How will waste be disposed of & the frequency of disposal? Describe:

VIA COUNCIL RUBBISH COLLECTION AND LOCAL REFUSE TIP

This is page number 87 of the minutes of the Community Services and Planning Committee held on Thursday 11 March 2021

Attachment 1
Attachments

Change of Use of an Existing Building from a Dwelling to a Neighbourhood Shop/Café/Take Away Food and Drink Premises

> How will waste be stored onsite? Describe:

IN COUNCIN SUPPLIED WHERLIE BINS

### SOCIAL AND ECONOMIC IMPACTS

- Will the proposal have any economic consequences in the area?
   Why/Why not?
- No 💢 Yes 🗆
- Will the proposal affect the amenity of surrounding residences by overshadowing/loss of privacy/increased noise or vibrations?
   Why/Why not?
- No 🕱 Yes □
- Is the development situated in a heritage area or likely to have an impact on any heritage item or item of cultural significance?
   Why/Why not?
- No 🕱 Yes 🛘
- What are the likely social effects of the proposal?
   (Issues which may need to be considered include demography/community services/amenity/quality of life/employment rates/health & safety)
- ·INCREASE EMPLOYMENT OPPORTUNITIES
- · CATER TO ALL DEMOGRAPHICS IN THE COMMUNITY
- · FACILITY AVAILABLE FOR COMMUNITY BNGAGEMENT & MEETINGS

This is page number 88 of the minutes of the Community Services and Planning Committee held on Thursday 11 March 2021

Chairman .....

OPERATIONAL AND MANAGEMENT DETAILS	
Note: This section is only relevant to commercial/industrial/public buildings and other non-residential uses  Description of operation GENERAC STORE  PROVIDING GROCELY LINES, LIGHT MO  PREPARED BEVERACES GIFTS & NARES.	
Numbers of staff TAKEAJAY FOOD & TAKEAJAY ALWA 2 FULLTIME (1 P/TIME) WINL ASSESS A Description of production process ALL DUE PROCESS & POWCIES NILL BE FOLLOWED TO DELIVER THE CONSUMER QUALITY PRODUCT Hours and days of operation MONDAY TO SUNDAY (5AM-10AM)	3
MILL VARY AS PER COMMUNITY & SLASONI Maximum expected number of customers day and at one time.  AT ONE TIME - IS  WILL VARY ON DAILY BASIS (50-100)  Type and quantity of goods handled including any bazardous substances.	
FRUIT + VEGE HOT FOOD / COFFEE LIGHT MEALS  List and describe the type of quantity of raw materials and finished products  MEAT BREAT)	Ю.
FISH PRVITA VEGE  FGGS  DAIRY  Advertising/business signage onsite  AT FRONT OF BUILDING - ROOF OR CLOS  TO FASCIA.	Æ
PROMOTIONAL FLAGS SECURED AT FRONT OF BUIL	DING
Applicant Signature  Date /5//2/2o2c  Applicant Signature  Date /5//2/2o2c  Privacy Policy – This information is required under the Environmental Planning and Assessment Act and Regulation to process your application. Your information would Comprise plant of a public register related to this purpose. This information will be kept by Council and disposed of I accordarize with the Local Government Disposed Authority. You are entitled to review your personal Information at any time by Contacting Gwydir Shire Council.	·

This is page number 89 of the minutes of the Community Services and Planning Committee held on Thursday 11 March 2021

# Cr Catherine Egan

### **Various Matters**

Bingara Swimming Pool

Cr Egan requested advice on how much the construction of the actual Bingara Swimming Pool replacement was and she was advised that the cost was \$1,409,847 (Plus GST)

The Hon. Melinda Pavey MP, Minister for Water, Property and Housing

Cr Egan advised the meeting that the Minister was in Bingara to announce funding at the Bingara Showground. Cr Egan took the opportunity to request whether the Minister would consider funding for community housing within Bingara. Cr Egan requested that a letter be forwarded to Minister Pavey requesting consideration of this request.

# **Cr Tiffany Galvin**

## **Graze on the Gwydir Event**

Cr Galvin gave the meeting an update about this event, which is being held on Saturday 24<sup>th</sup> April 2021.

## **Cr Jim Moore**

# Long Street and Gragin Road Intersection

Cr Moore requested an update on the planning to improve this intersection, which was provided.

## **Cr John Coulton**

# I B Bore Road Upgrade

The Mayor requested information about the planning for this upgrade, which was provided.

## Meeting closed 10.24 am

This is page number 90 of the minutes of the Community Services and Planning Committee held on Thursday 11 March 2021

Chairman .....